MAISON SENIOR LIVING • WEST VANCOUVER, BC A MUCH NEEDED PREMIERE ASSISTED LIVING AND MEMORY CARE COMMUNITY

REZONING, OCP AMENDMENT, DEVELOPMENT PERMIT APPLICATION • JANUARY 27, 2014 • COUNCIL





December 13, 2012

District of West Vancouver

Planning Department 750 - 17 Street West Vancouver, BC V7V 3T3

Attention:	Geri Boyle, Manager of Community Planning
Re:	Maison Senior Living Residence Rezoning, OCP Amendment & DP Application

Milliken Developments is pleased to be submitting the enclosed Rezoning, OCP Amendment & DP Application requirements for the Maison Senior Living Residence located at the northwest corner or Taylor Way and Keith Road. Assisted living housing, especially with memory care services, is a significantly under-serviced sector in West Vancouver and the Maison project proposes to directly address this community need with a 93 suite / 110-residence facility.

Policy H3 of the OCP contemplates applications with the exact characteristics of the Maison project and "recognizes that opportunities occur in limited site-specific situations where a housing need may be addressed in a manner that is consistent with the Principles of the OCP." With support of this OCP policy among numerous others, we are confident that this proposal meets the high expectations that are expected of an OCP Amendment.

The vision for this project was led by Milliken Developments with the assistance of NORR and several other specialty consultants. Valuable design and analysis was undertaken to ensure the feasibility of this project as well as to produce a very high quality proposal that maximizes all site opportunities and adequately mitigates any impact.

Enclosed in this booklet, as outlined in the following page, is the design rationale and design drawings to support our submission.

We look forward to your feedback on our submission. We strongly believe in the vision of the Maison project and are committed to its success, so please do not hesitate to contact Milliken Developments if you require any clarifications or additional information.

Sincerely,

Kate Milliken Binns kbinns@millikendevelopments.com





nning



CONTENTS

COVER LETTER

SECTION 1: DESIGN BRIEF – RATIONALE FOR PROPOSED DEVELOPMENT & NEIGHBOURHOOD CONSULTATION SUMMARY	SECTION 4: LANDSO LO.0 Cov L1.0 Tre
SECTION 2: ARCHITECTURAL RENDERINGS & SITE CONTEXT MATERIAL Perspective Images Colour Elevations Material Board Site Sections Context and Site Photos Neighbours' "Before and After" Photos	L2.1 Lan L3.0 Sch L4.1 Lan L4.2 Lan L5.1 Lan L5.2 Lan
SECTION 3: ARCHITECTURAL DESIGN DRAWINGS Cover DP10-01-01 Site Plan, Location Plan & Project Statistics DP20-00-01 Far Floor Plans & Calculations DP20-01-01 Lower Amenity Level DP20-02-01 Upper Amenity & Parkade Level DP20-03-01 Residential Level 01 - Memory Care DP20-04-01 Residential Level 02 - Supportive Living DP20-05-01 Residential Level 03 - Supportive Living DP20-06-01 Roof Plan DP30-00-01 Elevations DP30-00-02 Elevations DP30-00-03 Elevations DP30-00-04 Elevations DP40-00-01 Sections North – South DP40-00-02 Sections East – West	SECTION 5: SUPPOR Sustaina Market 0 Traffic In



SCAPE DESIGN DRAWINGS Cover Page ree Management Plan andscape Plan

Schedules & Notes andscape Details andscape Details andscape Sections andscape Sections

ORTING STUDIES & REPORTS nability Checklists t Overview : Impact & Parking Supply Study



SECTION 1: DESIGN BRIEF – RATIONALE FOR PROPOSED DEVELOPMENT & NEIGHBOURHOOD CONSULTATION SUMMARY

MAISON SENIOR LIVING RESIDENCE **DESIGN BRIEF - RATIONALE FOR PROPOSED DEVELOPMENT**

REZONING, OCP AMENDMENT & DEVELOPMENT PERMIT APPLICATION

The proposed Maison Senior Living, private pay, boutique assisted living and memory care (Alzheimers and dementia) community is spearheaded by long time West Vancouver residents Don Milliken and Mark Coleman. Don and Mark are the founding partners of Maison Senior Living. Maison's proposed 91 suite / 103 residences community at the northwest corner of Taylor Way and Keith Road is intended to address a serious need for high guality seniors' care in West Vancouver. At present, according to a recent study by the Altus Group there is an unmet demand for 900 assisted living and memory care, private pay (i.e. not government funded) beds in West Vancouver alone. The available supply of this style and quality of seniors' care in West Vancouver is 70 beds. These 70 beds are divided between Hollyburn House and Amica. In each of these communities it is very difficult to be accepted as an assisted living or memory care resident unless you previously lived as an independent resident in the same facility.

The sad state of affairs is that residents in comfortable independent living focused communities such as Hollyburn House, Amica and even the future Westerleigh usually progress to the point that they require more care than is available at these communities. At that point these seniors, and their families, often face the prospect of either moving to a publicly funded facility or moving outside of West Vancouver. Unfortunately, individuals who have resided in West Vancouver for decades are often forced to leave their home community to live elsewhere in the lower mainland. This is usually not the first choice of the senior or their families. Don Milliken experienced exactly this situation with his father beginning 8 years ago. His father and mother had lived in West Vancouver for over 30 years. His father's deteriorating condition led to home care, which worked for a while. When home care was no longer practical he was forced to move to a community outside of West Vancouver. His Alzheimer's excluded him from being accepted at Hollyburn House and Amica and it was the family's choice not to put him on a waiting list for West Vancouver government funded communities. Literally hundreds of West Vancouver families are facing similar situations. Maison Senior Living is intended to fill this much needed care for seniors in West Vancouver.

The generally accepted description of the levels of senior's care in Canada is independent living, assisted living and memory care. Independent living can be generally described as senior's living together in a community for social interaction and group activities and often dining in a common dining room rather than preparing meals

themselves. Independent living accommodations vary but often include one and two bedroom apartments with kitchens. Examples in West Vancouver of high quality, private pay independent living focused communities are Hollyburn House, Amica and the future Westerleigh. Assisted living communities provide a higher level of care for seniors who have somewhat of a level of physical and/or mental disability. In an assisted living community a senior may have some level of, perhaps, Alzheimers and/or may have difficulty, for example, getting dressed or showering themselves. They may also be taking some medications which may require management. In West Vancouver, Hollyburn House and Amica provide 35 beds each for seniors with assisted living needs. Generally, though, a senior will only be accepted as an assisted living resident in these communities if they have already been living in the community as an independent living resident. Memory care refers to seniors with Alzheimers or dementia. Because their memory has deteriorated, these seniors require considerably more assistance and guidance with most day to day activities. Memory care seniors may or may not require physical assistance. In West Vancouver there is no private pay memory care available.

The proposed Maison West Vancouver is a community designed for 66 residents with assisted living care needs and 37 residents with memory care needs. There will be no independent living seniors residents in Maison West Vancouver. Maison's building design reflects the two levels of high quality senior's care being provided. At the south facing front entrance to Maison West Vancouver, on Keith Road, there is a spacious ground floor patio adjacent to a large common area living room with library, fireplace, theatre, a games and meeting area, and a bistro. Upstairs, accessed via an elevator or winding grande staircase, is a large dining room with fireplace, an expansive outdoor deck, and a private dining room. This second level also includes the kitchen, staff offices, and a lobby connection to the covered parking. These two levels are for the use of Maison's seniors with assisted living care needs.

Behind the facilities described above are three residential floors. The lowest floor is designed exclusively for a maximum of 36 senior's with memory care needs. This floor has expansive outdoor areas with south facing patios and a large outdoor patio and walkway to the north. The outdoor area to the north is very private and peaceful as a result of retaining walls and the site's topography. In addition to large activity areas, this floor has its own spacious private dining room with large deck with a view of the Lion's Gate Bridge and Stanley Park.



Thirty eight seniors will occupy each of floors 2 and 3 with assisted living care needs. These assisted living floors each provide large activity areas, including a library area on each floor and both have generous south facing deck areas and excellent views. Seniors on the assisted living floors will dine, use the bistro, use the private dining room for a family gathering, watch a movie, sit by one of two fireplaces and generally gather and interact with other residents in those areas adjacent to the front entrance and described above.

From a regulatory perspective, the Maison Senior Living project requires a rezoning and amendment to the Official Community Plan if it is to be realized. It is clear that such an amendment is both anticipate and strongly supported by Policy H3 in the Housing chapter of the OCP because of the great improvement to housing diversity that comes with the Maison project. Detailed in this design brief, the enclosed design drawings are the specifics as to how the Maison project manages to meet and go beyond the H3 policy intent:

- minimal impact on established areas in terms of access, traffic, parking, and obstruction of views;
- provides a degree of physical separation (e.g. a road, green belt, alternate use, or change in natural grade) from the surrounding neighbourhood
- housing types include low-rise multiple family housing and supportive housing
- housing is intended for people with special accessibility needs, including certain forms of seniors' housing, should be located on relatively flat sites, close to transit, services and amenities
- siting, design and building forms contribute to desired neighbourhood character

With this, it is anticipated that the Maison application will be recognized as a noteworthy example of an appropriate OCP amendment that aligns with the District of West Vancouver planning principles and meets long-term community needs.



COMMUNITY CONTEXT

Demographic trends in North America, British Columbia and West Vancouver are well recognized with the largest segments of our population quickly approaching retirement and senior-status. The OCP for the District of West Vancouver repeatedly acknowledges this statistic reality and further reveals that this trend is amplified in West Vancouver, where populations are notably older than neighbouring municipalities:

"Over the decades, West Vancouver's demographic profile has shifted from a fairly homogeneous population of mostly young families with children, to one of a greater proportion of older residents and smaller families.

BC Stats projections indicate that the aging trend in West Vancouver will continue, with fewer young children and youth and significantly more older people than today.

The Maison Senior residence in West Vancouver is a specific reaction to address these new population characteristics and to ensure a known void is filled for the future needs of the community.

Specifically, the Maison project is targeted at a segment of the aging population that can no longer live independently. Assisted living with memory care is a critical component of housing diversity which many communities continually strive to develop, so older residents can remain in their neighbourhoods and close to family. Along with the specific statistics that are provided in the Altus report, this reality is also clearly recognized in the OCP:

"West Vancouver's growing proportion of older residents will require a considerable increase in health, support and housing services to meet their varied needs."

Further support for the project within a community context is found in the Social Planning chapter of the OCP where greater accessible is encouraged for buildings with more diverse health and wellness services. These specific elements of social planning are main tenets in Maison Senior Living community.

SITE CONTEXT AND LAND USE

This application proposes to consolidate and rezone the properties 707 Keith Road and 825 Taylor Way, located the northwest corner of Taylor Way and Keith Road. Currently zoned RS3, the resultant zone will be a Comprehensive Development (CD) zone fitting for a seniors' specific use.

ADJACENT LAND USES ARE:

- **NORTH:** two single-family lots zoned RS3. The lots are up-slope of the Maison site with several mature trees existing within the setback area on each side of the property line.
- **SOUTH:** across Keith Road, the Evelyn project is zoned CD with a mix of residences ranging from single family houses to apartment buildings.
- **EAST:** five single-family lots zoned RS3, across 4 to 5 lanes of Taylor Way. The homes are east of a soil bank and a line of trees that line Taylor Way. Only a very small portion of houses are visible from the street.
- **WEST:** two single-family lots zoned RS3. Several mature trees exist within the setback area on each side of the property line.







A summary of the site statistics for the proposed 3 to 4 storey Maison residence is as follows:

PROPOSED ZONE CHARACTERISTICS

Site size	6434.55 sqm
Building Coverage	42%
Floor Area Ratio (FAR)	0.98
Maximum Height	14.5 m

Note: statistics are generated from the gross site area before accounting for a 172 sqm road dedication

As indicated above, the H3 policy recommends an OCP amendment for single family properties such as the an RS3 zone to a denser form if the resulting use is contextually appropriate, sensitively designed and notably beneficial to housing diversity in a meaningful way. The relationship of this relatively denser project to Taylor Way is supported by strong planning logic that often points to denser forms along main transportation corridors. Such developments along busier roads provide an effective transition to the less dense, single family neighbourhoods further from the road and are a common urban design strategy. The wider width of this arterial road also provides good distance between the single family houses to the east, in addition to the heavy tree cover that exists along the road as a screen. The Evelyn project to the south is just north of Park Royal and includes a multi-family development in the scale proportional and greater than the Maison proposal. From a land use perspective, the Maison development provides a logical extension of slightly increased density moving north from the important commercial hub of Park Royal, especially for a needed seniors' facility like the Maison residence. Lastly, the strategies to ensure an appropriate interface with the single-family homes to the north and west are described in the Design sections below.

Also relevant in the assessment of the Maison proposal are other OCP amendments recently transacted in the District of West Vancouver. The above mentioned Evelyn project is a relevant example for the Maison project as is the recent Westerleigh development. The Evelyn project reinforces the OCP vision of increasing density in sites close to commercial centres with a diversity of housing. The OCP amendment for the Westerleigh seniors' project was supported under the framework of the H3 policy for also filling a housing need in the community. Both the site and policy context of these precedent examples lend strong support for the OCP amendment rationale for the Maison project. Notably, the Westerleigh does not provide the breadth and diversity of assisted living and memory care services that will be available at the Maison residence. As a result, the housing niche filled by the Maison project is arguably even more beneficial to the community than the Westerleigh.



SITE, BUILDING AND ARCHITECTURAL DESIGN

The enclosed Maison design drawings illustrate the various considerations and treatments that were given for the facility and surrounding interfaces. The final design was derived through an iterative process including conscious design and valuable input from District planning staff and the development review committee. The building orientation and aesthetics were systematically designed and redesigned to arrive at a solution that best considers the site and neighbourhood context.

The Maison property slopes consistently down from the northwest to the southeast. This aspect of the site along with the adjacent single-family houses to the north and west provide the main considerations for siting the building and designing the appropriate form given the interfaces to the adjacent properties. In this regard, a notable design decision was to locate the building closely to and along Taylor Way. The majority of the building mass was purposefully directed at the east side of the site and set into the natural site grade. This yields a maximum distance between the Maison building and the adjacent house at the southwest along with a much shorter building height adjacent to the northern houses. The east elevation of the building illustrates that the south portion of the building is 2-storeys stepping up to 4-storeys. Moving further north, the increasing grade decreases the building height to 3-storeys, eventually revealing a building height of no more than 2-storeys above existing grade. The building is in fact 3-storeys at the north end, but has been purposefully recessed into the existing site topography to create an appropriate interface with the northern houses. Similarly, the north elevation reveals that the building is even more recessed at the northwest corner vielding a building height of only 1.5- storeys above existing grade. The building siting and form were also informed by various internal modifications such as the reposition of the kitchen to front Taylor Way rather than be closer to the existing house. In all, the exercises to continually refine these building elements led to a building form and location that fully considers the site context and respects the neighbouring properties. These design decisions are one example where the proposal is consistent with Policy NE 2, which is intended to minimize visual impacts of new development through design and construction.

The architectural aesthetic of the Maison residence is contemporary coastal style and has been thoughtfully designed to appropriately integrate into the local community and context. The horizontal roof planes of the building allow for a lower building profile to reduce visual impact and overshadowing. Elements of the facade with generous use of wood and glazing give a cadence to the building walls, and together with the various decks and courts, the building generates a unique character. The use of stone at the building base, cement board siding and panel systems for the upper floors and use of timber structure and detailing give the building a classic West Coast expression. A natural colour palette will also be used to ensure the building blends into the natural surroundings.

Given that the Maison residence will be an on-going operation, there The overall landscape strategy for this project is to provide a calming natural environment for the use and enjoyment of residents and visitors. is vested interested in incorporating sustainable and green building The front yard will have a slightly more ornamental feel picking up some elements that will make the residence both energy efficient and a more enjoyable place to live. To this end, a number of components have of the character of Taylor Way above the Upper Levels Highway with a been woven into the building design that meets the intent of superior formal row of cherry trees and under plantings. The treatment of the corner of Keith Road and Taylor Way will provide a balance of a strong environmental design stated in OCP Policy BF–A1. A benefit of this is also corner treatment with the provision of some views for the residents. Low the relative reduction in greenhouse gas emissions that is targeted in the Climate Action chapter of the OCP. Included in the efficiency elements retaining walls and site signage will be clad in natural stone. of the project will be lower flow plumbing fixture for water reduction and strict insulation and glazing measures. Mechanical systems will be The rear yard and flanking side yards respond directly to the natural optimized during detailed design to ensure the best balance of personal forest character of the site. Tree retention and restoration to a healthy natural condition has been a priority with an exhaustive tree inventory comfort and system efficiency for reduced consumption. In relation to other experiential components, local and regional materials and systems and analysis forming the basis of the tree management planning and will be used whenever possible, including the use of wood structure for retaining wall configuration. This again supports the intent of Policy accents and exterior deck elements. Low emitting materials and paints NE 2 to minimize or mitigate environmental impact through restoration will be specified and are in line with wellness goals of the facility. The practices. Particular attention has been paid to trees along the north and south facing facade of the building is also an important component that west edges of the site to maintain dense screening between the project will provide daylight and views from key gathering areas in the residence. and adjacent homes. Where gaps in the existing planting do exist, Lastly, a vegetated roof over the common amenity area and a reflective additional evergreen and deciduous trees will be planted in a natural roof over the remainder of the building will be provided to significantly pattern. The existing dense mixed hedging along the Taylor Way frontage reduce heat-island effect from the new building and help further will also be retained to provide screening to the building. Understory realizing the intent of Policy NE 2, by helping to minimize environmental plantings will be predominately native to maintain a consistency with the and visual impacts of the building. existing site and in response to solar access.

In conclusion, numerous design strategies were utilized to ensure the A range of open spaces has been provided for the use of residents and suitable integration of the Maison residence into the surrounding area. with an understanding of the range of capabilities. Each space has a The result is a building that strives and successes to contribute positively unique character in response to its solar orientation and views. At grade to the neighbourhood character. patios have been provided at the north and west faces with an accessible path connection around to the front of the building to a generous south LANDSCAPE DESIGN facing terrace.

Elevated patios are also provided adjacent to amenity and dining areas An Environmental Site Inspection and an Arborist Report were completed and at key locations with sun exposure and distant views. for the project, which meets the intent of Policy NE 7 to inventory natural assets on site. As detailed in these reports, the existing site is Sustainability has been further addressed in part through the protection predominately in a natural condition with a broad range of native plant material mixed in with several invasive species. While there are a number and enhancement of the retained site, the use of a native drought tolerant plant palate, and through the introduction of storm water management of valuable trees, many of the existing trees have previously been topped strategies including rain gardens to detain storm flows. and are in fair to poor condition. The more valuable trees are located along the north property line and will prove valuable in their retention. The siting of the building and the creation of usable landscape open space is in direct response to the site opportunities. The proposed landscape design demonstrates continuity with the surrounding environment by maintaining the pre-existing site contours.







INFRASTRUCTURE

A Servicing Brief completed by CREUS Engineering and it has been determined that the requirements of the proposed Maison development can be accommodated within the existing capacity of the District civil infrastructure. Given the central and urban location of this redevelopment, it is clear that the project does not unduly burden the existing infrastructure. Specific to stormwater management, the project is also committed to the intent of OCP Policy NE 8 and to deliver a stormwater management solution in a location and manner that promotes site sensitive design.

A Traffic Impact Study completed by the MMM Group indicates that there would be no major traffic or parking impacts generated from the Maison project. The nature of a seniors' residence, especially with memory care services, typically does not generate a high level of traffic or parking impact and any minor impact can and has been readily mitigated. As a result, filling this housing need with a facility such as the Maison project consequently fulfills the Transportation & Mobility Policy T2 and T5, to reduce vehicular dependency. Specifically addressed in the report is that "The north and southbound left-turn lanes at the Keith Road / Taylor Way intersection are anticipated to accommodate future traffic volumes such that vehicle queues (generated by left-turning traffic) will not spill back into the through traffic lanes on Taylor Way." This statement is true in a condition with or without the Maison development. The overall minimal impact associated with the traffic and parking requirements of the Maison project is consistent with expectations of the H3 policy.

CONCLUSIONS

We are confident that the Maison Senior Living project will be a significant benefit to the housing diversity of West Vancouver given the community demographic trends and local assisted living statistics. The proposed location for the Maison residence is ideal for a small, highquality assisted living and memory care community as the site offers very convenient access to family members and staff taking transit and provides for beautiful views for residents from a number of terraces and balconies. Our project team has invested a great each of thoughtfulness, working with the existing site topography and features, to create a building and landscape design that integration sensibly into the natural surroundings. Numerous sustainable features are also incorporated to enhance the living experience for residents and lessen the impact on our environment. We are proud that this application meets the very high standards set for the Maison Senior Living project and we look forward to taking the next steps toward realizing the vision for this important residence to West Vancouver.



From the initial meeting until present day, there have been 14 opportunities for interested parties/neighbours to obtain information, discuss their views and ask guestions about the proposed development.

- 1. June 6, 2012 (6 months prior to application submission) On June 5th, Don Milliken and Kate 5. Milliken Binns sent introduction letters to the homeowners of 736, 752 and 760 Eden Place (the immediate adjacent neighbours), expressing our willingness to meet to introduce our proposed project and show them preliminary plans. Denise Beck and Robert Koby responded and a meeting was set for the evening of June 6th. At this meeting, preliminary plans and studies were 6. reviewed, and Don and Kate reiterated several times their desire to work with the immediate neighbours to effectively screen our building and to provide a comfort level with the proposed development. We left our business cards, offered to return to meet with Denise and Robert at any time and encouraged them to contact us with suggestions, guestions or concerns. We also offered to try to incorporate any reasonable design suggestions that the Beck/Kobys might have. We didn't hear directly or proactively from the Beck/Kobys again.
- 2. June 7, 2012 (6 months prior to application submission) – On the evening of June 7th, Don and Kate met with representatives of the Cedardale Ratepayers Association and ADRA (including Curt Shepard and Gordon Ward Hall), as well as a few immediate and non-immediate neighbours, at the West Vancouver Recreation Centre, to introduce our proposed development at the corner of Taylor Way and Keith Road. There were approximately 10-15 people present. Don introduced 7 Milliken Developments and gave a brief company background, and then we discussed the strong need for assisted living and memory care beds in West Vancouver. We reviewed highlights of the Altus demand study and then went through a preliminary plan package. We left our business cards and encouraged attendees to contact us with comments, thoughts or questions. We didn't hear back from any attendees.
- 3. June 26, 2012 (5 1/2 months prior to application submission) – Don and Kate met with the owners of 736, 752 and 760 Eden Place, and two people who live on Capilano Road (apparently friends of the hosts). We had already met with the owners of 760 Eden Place at their neighbouring home on June 6th, and the owners of 736 Eden Place attended the information meeting we held at the West Vancouver Recreation Centre on June 7th. What was planned as a 2-4 person meeting turned out to be 8 people, plus Don and Kate. The meeting was a result of the introductory letter sent on June 5th to the immediately adjacent neighbours. Don and Kate gave the Eden Place neighbours a brief background on Milliken Developments and some basic information on our Calgary seniors' development. We then discussed the strong need for assisted living and memory care in West Vancouver and went through a plan package. Four of the people present 8. had already seen the information at previous meetings. Construction timing and duration were briefly discussed, as was the fact that we haven't made an application to the District yet, as we wanted to meet with the neighbours and receive their feedback prior to our submittal.

The meeting concluded with Don and Kate leaving three sets of the plan package with the Eden 9. Place neighbours along with business cards. We offered to return for a follow-up meeting if desired and to incorporate any reasonable design suggestions that any of the group might have. We did not hear anything further from any attendees.

4 December 12, 2012 – Rezoning, OCP Amendment and Development Permit Application submitted.

- April 8, 2013 Council meeting to request Council's approval to move forward with Community Consultation and the Design Review Committee. Council unanimously approved the request. No neighbours attended or spoke at this meeting.
- May 28, 2013 Community Consultation Meeting took place at the West Vancouver Public Library. This meeting was noticed and advertised per proper District of West Vancouver protocol, and was attended by the three immediate Eden Place neighbours, among others. At this meeting, Geri Boyle gave an overview of the application as it relates to zoning and the OCP etc. Don Milliken, Ron Poon (architect) and Gerry Eckford (landscape architect) then presented the proposed development. Studies, plans and images were reviewed, and the applicant team responded to questions about traffic, parking, landscape screening and neighbourhood impact. Denise Beck (resident of 760 Eden Place) asked why we hadn't taken photos from her home/ property as part of our contextual background work. We replied that we were happy to do so and would be in touch to set up the photos, as we would require her specific permission to access her property.
- Early June, 2013 Kate contacted the owners of 736, 752 and 760 Eden Place to attempt to set up a time to access the three properties, to take the photos that Denise Beck had requested at the public meeting. When Kate spoke with Denise, Denise asked "Why would you be taking these photos?", and when Kate reminded her about her request at the Community Consultation Meeting, Denise said "Oh, ok. I'll have to strategize with my neighbours and get back to you." Nothing further was heard from any of the neighbours until June 28th, when Diamond Karim (owner of 752 Eden Place) sent an email to Kate, advising that "we have requested and are awaiting further clarification from the District of West Vancouver". We are still unsure as to why 13. the District needed to be consulted about a request made by Denise Beck. Finally, on July 19th, Andrew Franks emailed Kate to advise that access to the properties was granted, and his list of homes to photograph had expanded to include 770 and 780 Eden Place, which are non-adjacent properties to our site. In the spirit of cooperation, we agreed to include these homes in our photo session. Andrew Franks granted us access just days before our July 25th DRC meeting, and as a result, the photos couldn't be included in that package, so we elected to attempt to schedule the 14. photos right after the DRC meeting.
- July 25, 2013 Design Review Committee meeting, where Immediate neighbours were in attendance. Some of the immediate neighbours elected to make comments at the end of the meeting expressing their opposition to the development. DRC recommended resubmission to address several relatively minor items.
- August 16, 2013 After much scheduling difficulty due to the homeowners' schedules (vacation etc), photos were taken by a professional photographer of 736, 752, 760, 770 and 780 Eden Place, with Don and Kate in attendance. The photo locations were chosen by the homeowners. The owners of all homes except for 770 Eden Place were present for the photos (they had directed us to take exterior shots only), and a lengthy, friendly and informative discussion was had with the owner of 780 Eden Place, Christopher Loat during the photo session. It was clear that Christopher Loat was confused about the height of our building, and we attempted to clarify this item for him, as well as explain about the significant greenbelt we are creating between our building and the neighbours' homes. The meeting ended on a very friendly note.

10.

- 11.

 - in total attended the Open House.

A follow-on meeting to discuss the development took place immediately after the Open House. The invitees for the meeting were those who spoke in opposition of the development proposal at the October 7th Council meeting. Fewer than half of the invitees attended the meeting. The meeting was attended by Councillor Cameron, Councillor Soprovich, Councillor Booth, Lisa Berg, Bob Sokol, the development team and the opposing speakers that elected to attend. The meeting lasted for an hour and a half, and speakers had full opportunity to ask questions and make comments to any of the participants.

From the initial meeting until present day, there have been 14 opportunities for interested parties/ neighbours to obtain information, discuss their views and ask questions about the proposed development.



October 5, 2013 - On Saturday, October 5th, Don and Kate met with the owners of 736, 752, 760, 770 and 780 Eden Place to discuss updated plans and images of the proposed development. The meeting took place in the Karim's (752 Eden Place) home. In advance of this meeting, Don sent the email contained in the fourth attachment to this email. The homeowners didn't offer much feedback in response to the information presented, and once again, Don and Kate reiterated that any reasonable suggestions from the group would be incorporated into our design and plans. No such suggestions were made at this meeting. We also offered to come back for further discussion if any of the group requested it.

October 7, 2013 - Council meeting where District Staff reported on the Community Consultation process. The immediate neighbours spoke in opposition, along with a few non-immediate neighbours. Council directed an additional Community Consultation meeting to occur prior to making a decision on whether to move the project forward.

12. October 17, 2013 - Design Review Committee meeting. Immediate neighbours were in attendance. Some of the immediate neighbours elected to make comments at the end of the meeting in opposition of the proposal. It was also made apparent at this DRC meeting that several of the DRC members had been approached by the immediate neighbours outside of the formal DRC meetings, to ask the members to come to their homes so the homeowners could further discuss their opposition to the development proposal. At least one DRC member accepted this offer and discussed his visit to the neighbours' homes at the DRC meeting. The DRC recommended resubmission to address five minor items.

November 21, 2013 - DRC meeting where the proposal received unanimous support. Immediate neighbours were in attendance. During the comment period, it was made apparent that several of the DRC members had, at the neighbours' invitation, visited the immediate neighbours' homes. Their findings generally were that the neighbours' concerns were perhaps overstated and the proposal received unanimous support.

December 5, 2013 – Open House at the West Vancouver Seniors Centre. The Open House was 4 $\frac{1}{2}$ hours long and was advertised according to District protocol. The neighbours were permitted by the District to set up display materials, hand out information and engage with Open House attendees alongside the development team. Comment cards were available to be filled out and all received correspondence has been posted on the District's website. Approximately 75 people



SECTION 2: ARCHITECTURAL RENDERINGS & SITE CONTEXT MATERIAL





KEITH ROAD PERSPECTIVE







FRONT ENTRANCE







SOUTH TERRACE





EAST ELEVATIONS WITHOUT LANDSCAPING





EAST ELEVATIONS







SOUTH ELEVATION





NORTH ELEVATIONS WITHOUT LANDSCAPING



NORTH ELEVATIONS





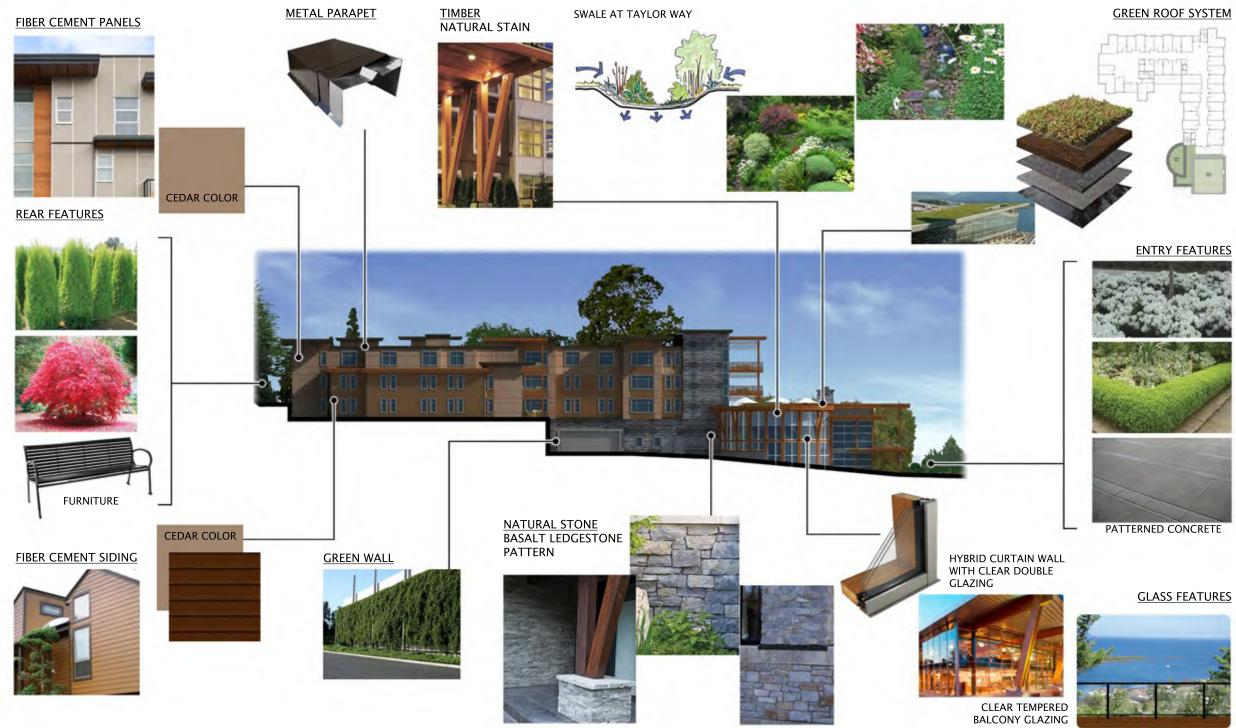
WEST ELEVATIONS WITHOUT LANDSCAPING





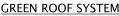
WEST ELEVATIONS







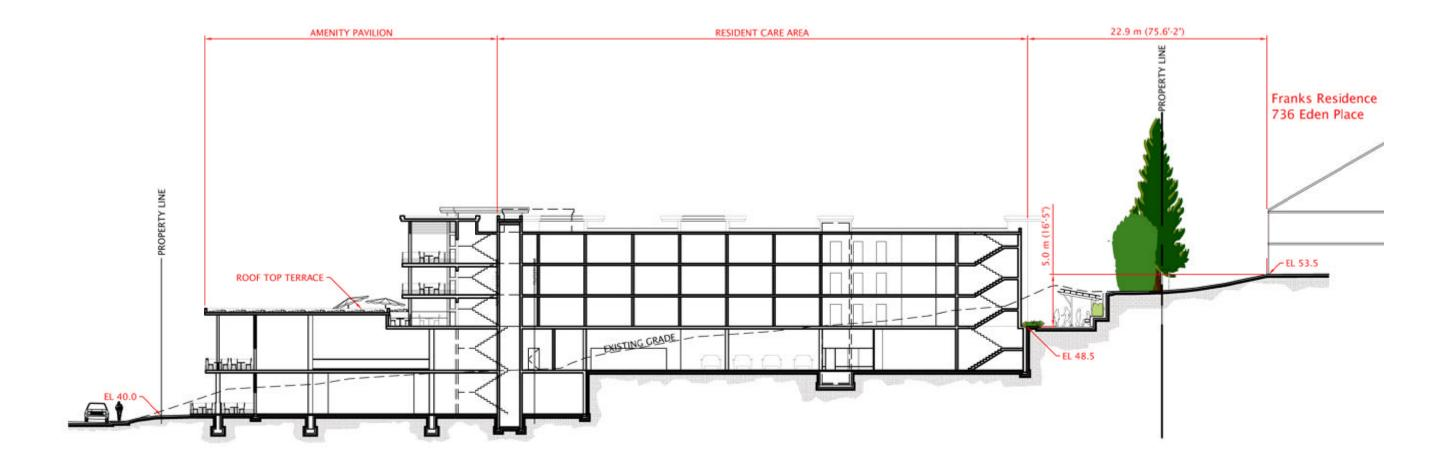
MATERIAL BOARD

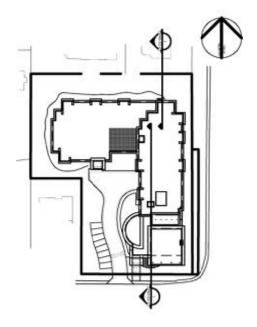




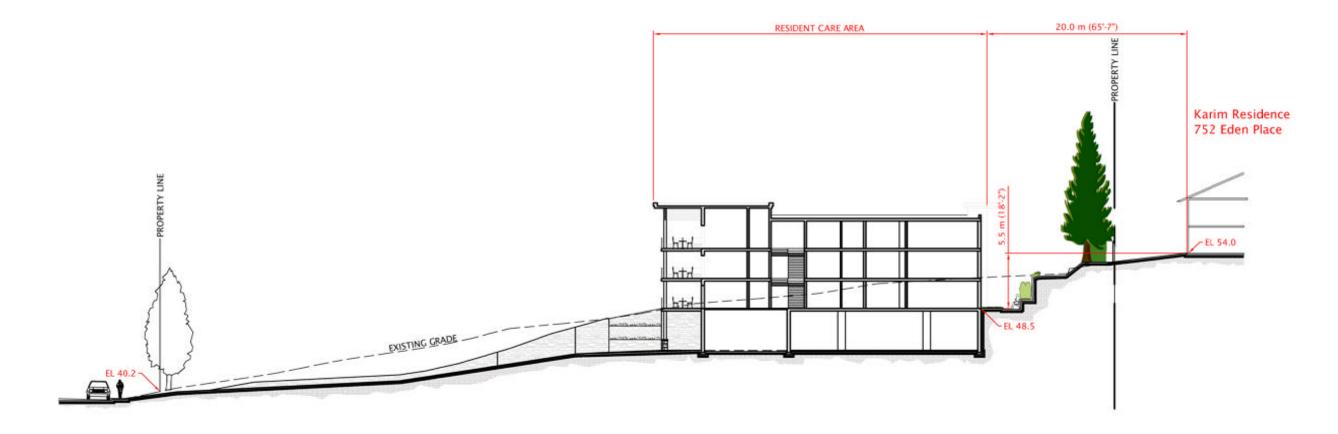


SITE SECTION AT 736 AT EDEN PLACE



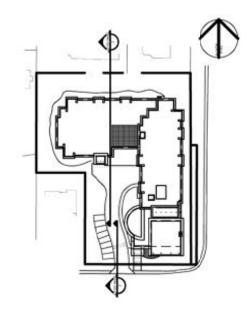








SITE SECTION AT 752 AT EDEN PLACE





















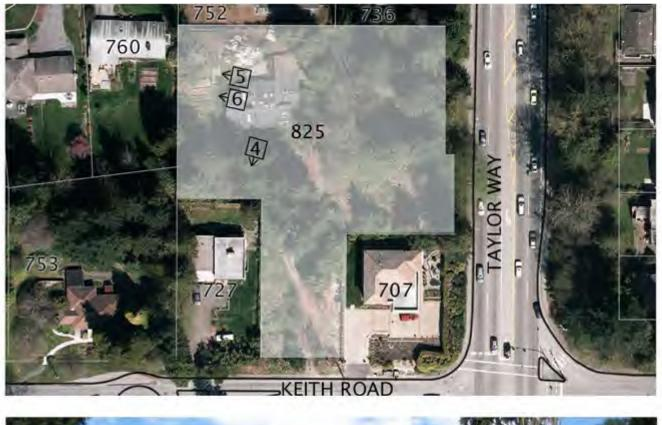




SITE PHOTOS















SITE PHOTOS







SITE PHOTOS










KEY PLAN: NEIGHBOUR'S PHOTOS





736 EDEN PLACE





BEFORE

752 EDEN PLACE







BEFORE

760 EDEN PLACE









770 EDEN PLACE







780 EDEN PLACE





SECTION 3: ARCHITECTURAL DESIGN DRAWINGS

MAISON SENIOR LIVING

825 TAYLOR WAY & 707 KEITH ROAD, WEST VANCOUVER, BRITISH COLUMBIA

MILLIKEN DEVELOPMENTS 334-901 WEST 3RD ST NORTH VANCOUVER, BC

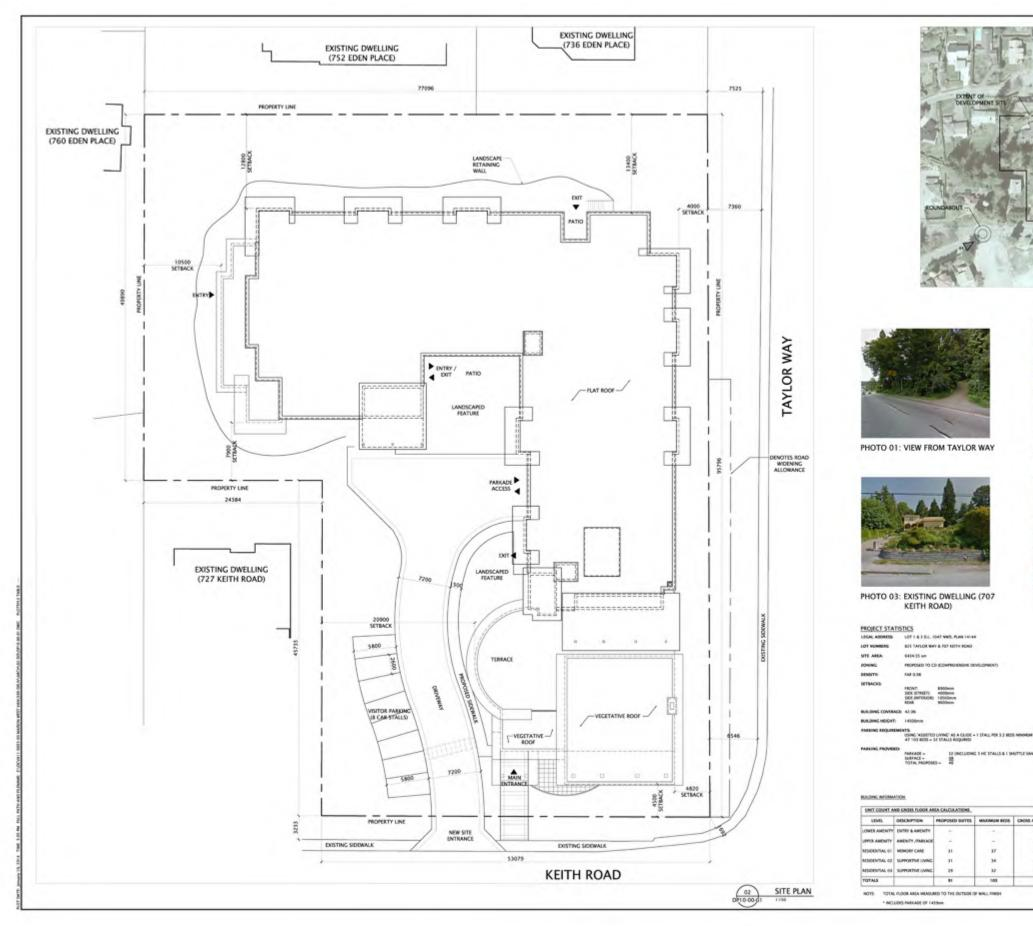


DEVELOPMENT PERMIT: JANUARY 27, 2014 DEVELOPMENT PERMIT NO. 12-084 NORR FILE: OCVA-11-055

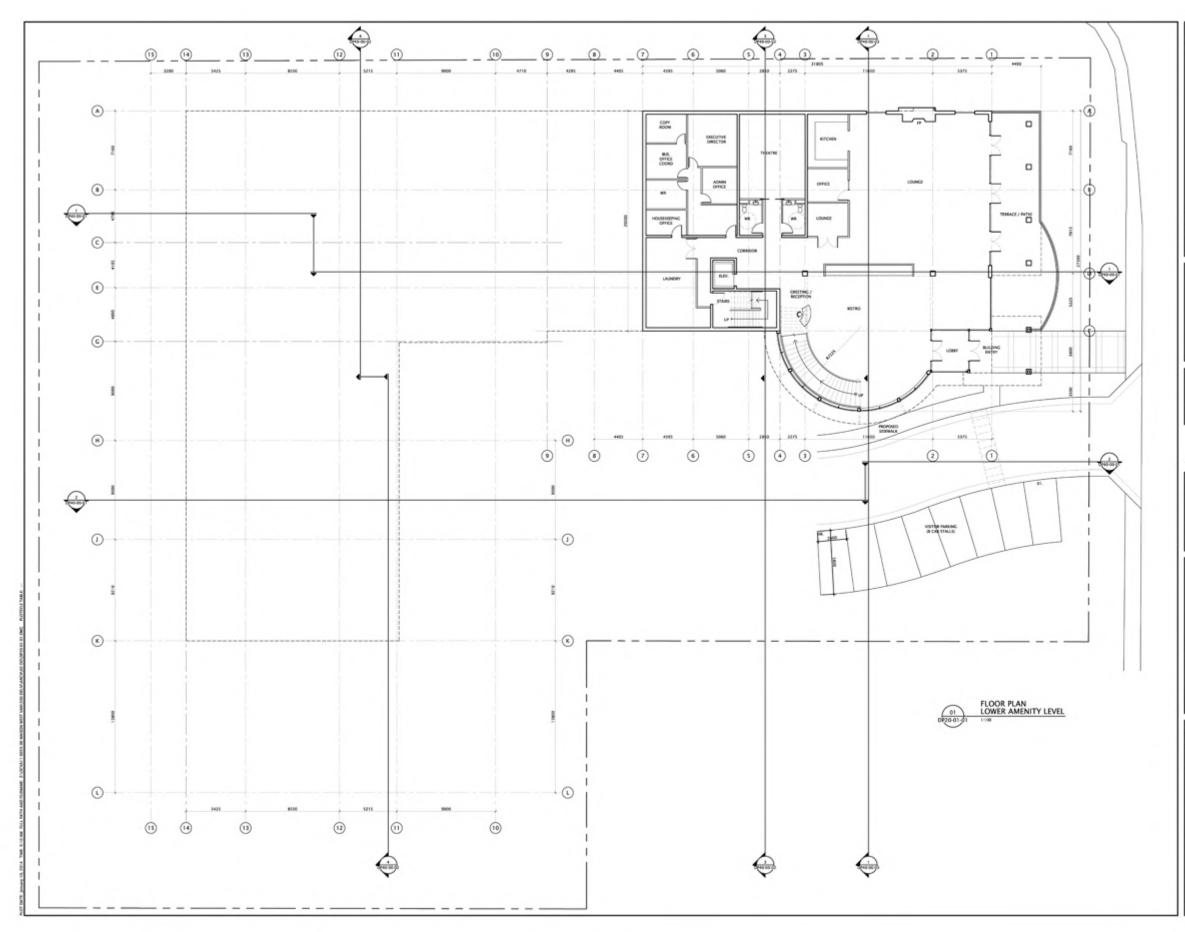
TREE CONSULTANT	TRANSPORTATION	STRUCTURAL	SURVEY	CIVIL		LANDS	SCAPE	AR
RADIX Tree & Landscape Consulting Sulte 264, 718-333 Brooksbank Ave. North Vancouver, British Columbia V7J 3V8 T 778 3196164 F 778 2620140	MMM Group Ltd. 1045 Howe Street, Sulte 700. Vancouver, British Columbia V62 ZA9 T 604 685 9381 F 604 683 8655 www.mmm.ca	Glotman Simpson Consulting Engineers 1661 West 5th Ave. Vancouver, British Columbia V35 5K7 T 604 734 8822 F 604 734 8842 www.glotmansimpson.com	Chapman Land SurveyIng Ltd. 107 - 100 Park Royal South West Vancouver, British Columbla V7T 1A2 T 604 926 7311 F 604 926 6923 www.http://www.chapmansurvey.com/	Creus Engineering Ltd. 200 - 901 West 16th St. North Vancouver, British Columbia V7P 1R2 T 604 987 9070 F 604 987 9071 www.creus.ca		200 - 901 West 16th St. 1690 West 2nd Ave. North Vancouver, British Columbia Vancouver, British Columbia V7P IR2 V61 1144 T 604 987 9070 T 604 683 1455 F 604 987 9071 F 604 683 1455		NORF 710 - Vance VGE 2 T 604 F 604 WWW.
				CP-1	DRIVEWAY & SERVICING PLAN	L1.0	TREE MANAGEMENT PLAN	DP00-
				SMP	STORMWATER MANAGEMENT PLAN	L2.1 L2.2	LANDSCAPE PLAN LANDSCAPE PLAN NOTES & SCHEDULES	DP10-
						L3.0	LANDSCAPE DETAILS	DP20- DP20-
						L4.0	LANDSCAPE SECTIONS	DP20-
								DP20-
								DP20-
								DP20-
								DP30- DP30- DP30- DP30-
								DP40- DP40- DP40-

RCHITECTURAL

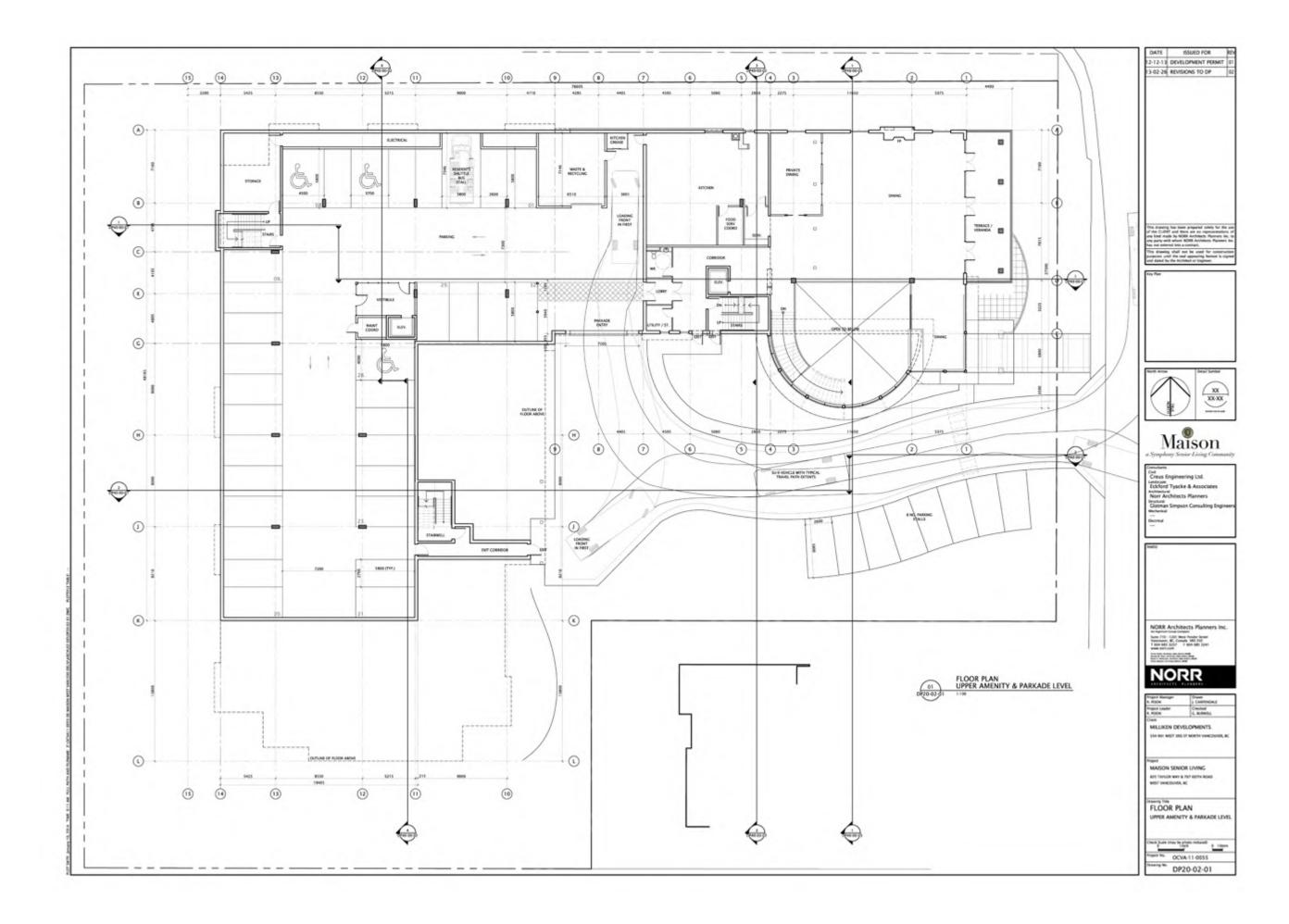
RR Architects Planners - 1201 West Pender St. couver, British Columbia 2V2 94 685 3237 14 685 3241 v.norr.com 0-00-00 COVER PAGE SITE PLAN, LOCATION PLAN & PROJECT STATISTICS 0-01-01 LOWER AMENITY LEVEL UPPER AMENITY & PARKADE LEVEL RESIDENTIAL LEVEL 01-MEMORY CARE RESIDENTIAL LEVEL 02-SUPPORTIVE LIVING RESIDENTIAL LEVEL 03 SUPPORTIVE LIVING ROOF PLAN 0-01-01 0-02-01 0-03-01 0-04-01 0-05-01 0 0-06-01 Maĭson ELEVATIONS ELEVATIONS ELEVATIONS ELEVATIONS 0-00-01 0-00-02 0-00-03 0-00-04 a Symphony Senior Living Com NORR Architects Planners Inc. 0-00-01 0-00-02 0-00-03 SECTIONS NORTH - SOUTH SECTIONS EAST - WEST SECTIONS EAST - WEST An Ingenium Group Company Suite 710 - 1201 West Pender Street Vancouver, BC, Canada V6E 2V2 T 604 685 3237 F 604 685 3241 www.norr.com Victor Selth, Architect, AAA, RAich, MARC Bread W. Poor, Architect, AAA, MArch, MARC Brace G. McKende, Architect, AAA, MArch, MARC Genn Barwill, Architect, MArch, MARC NORR

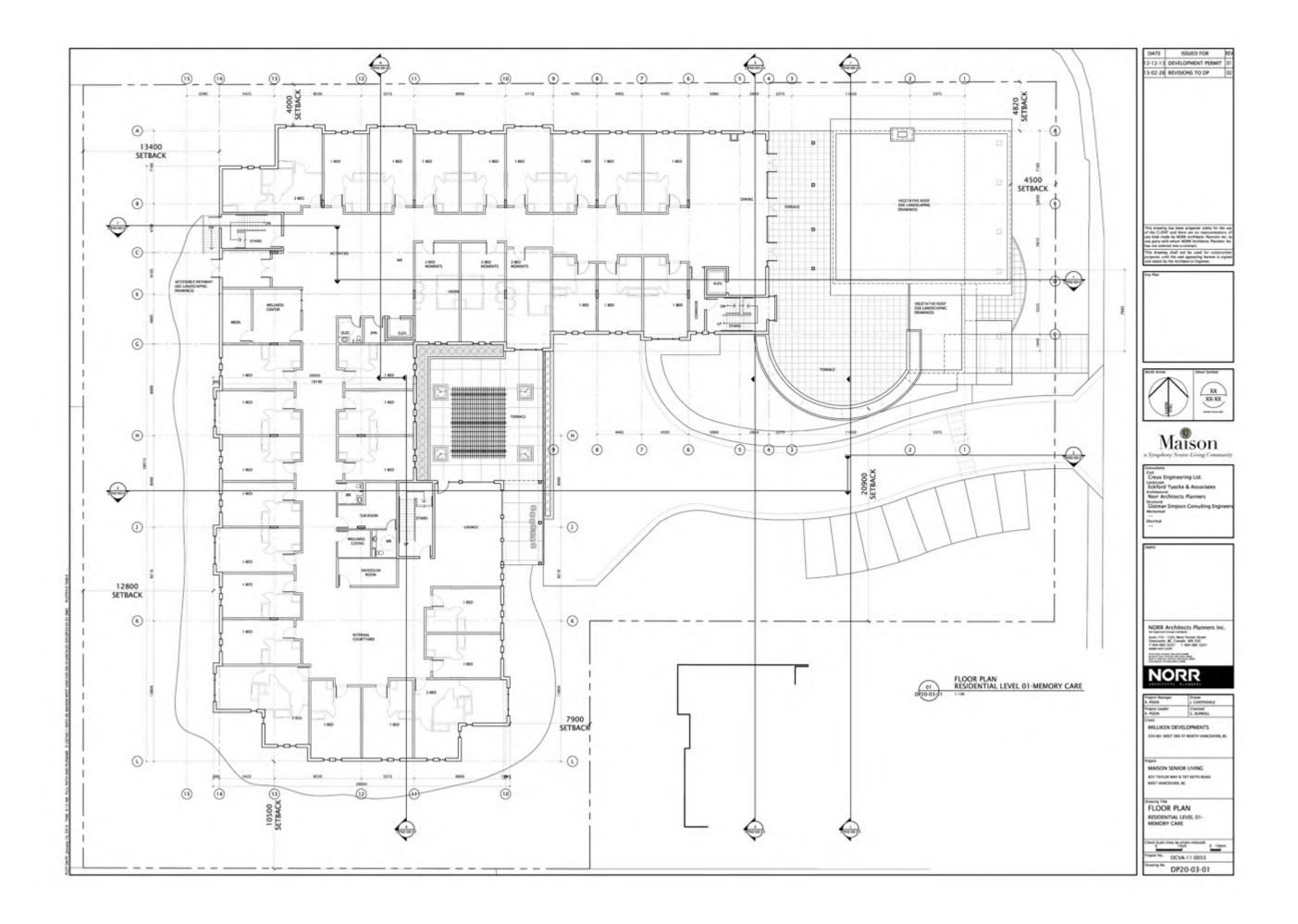


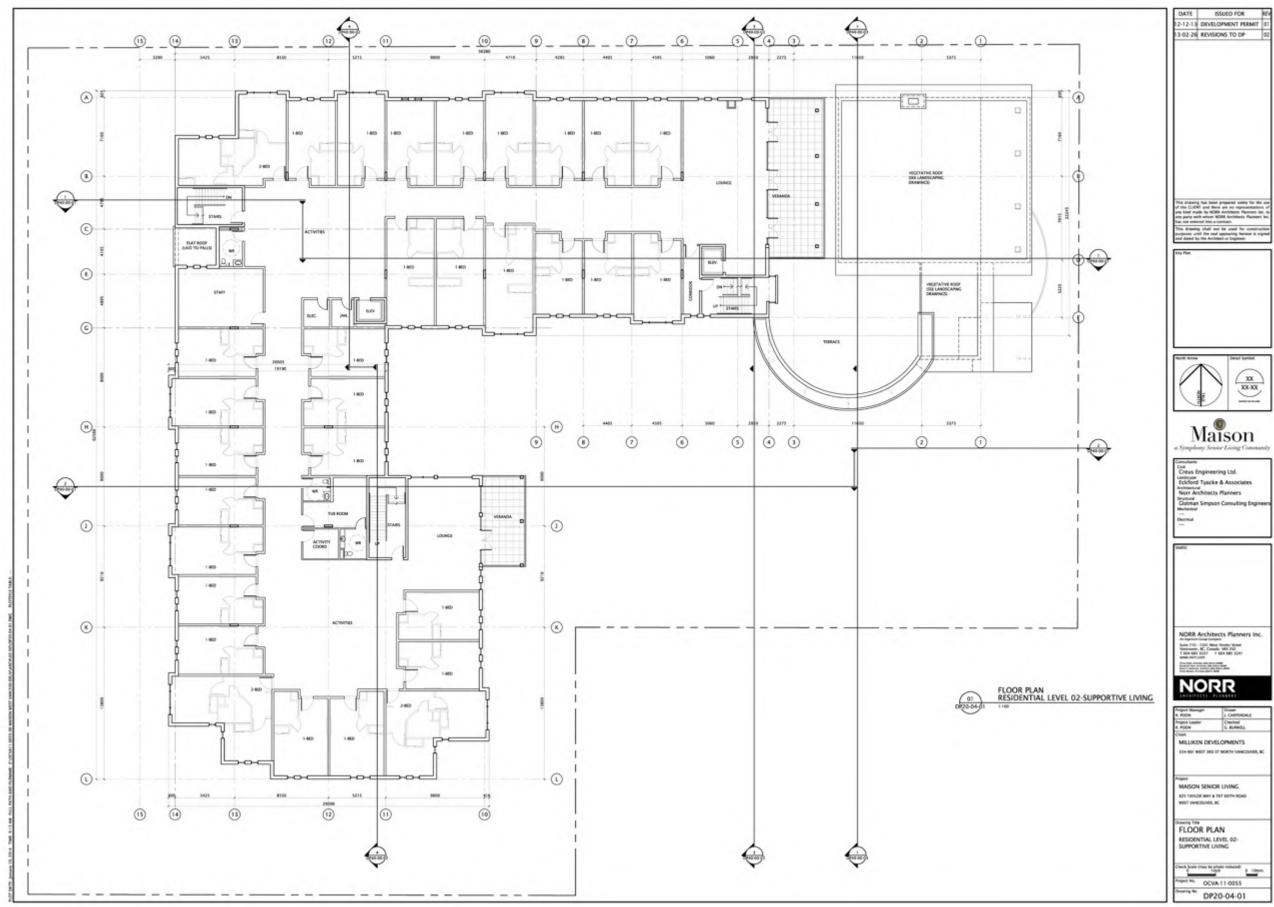




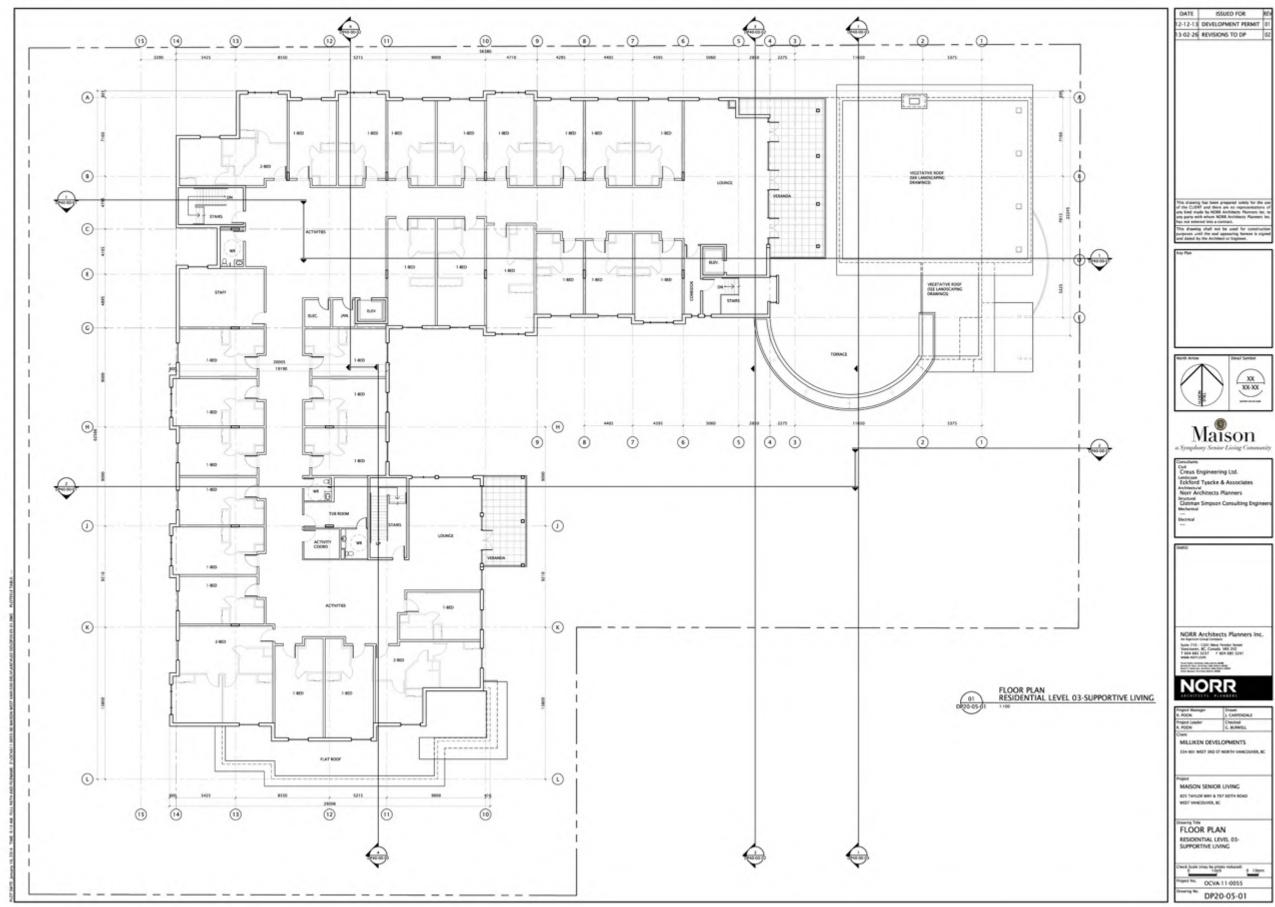




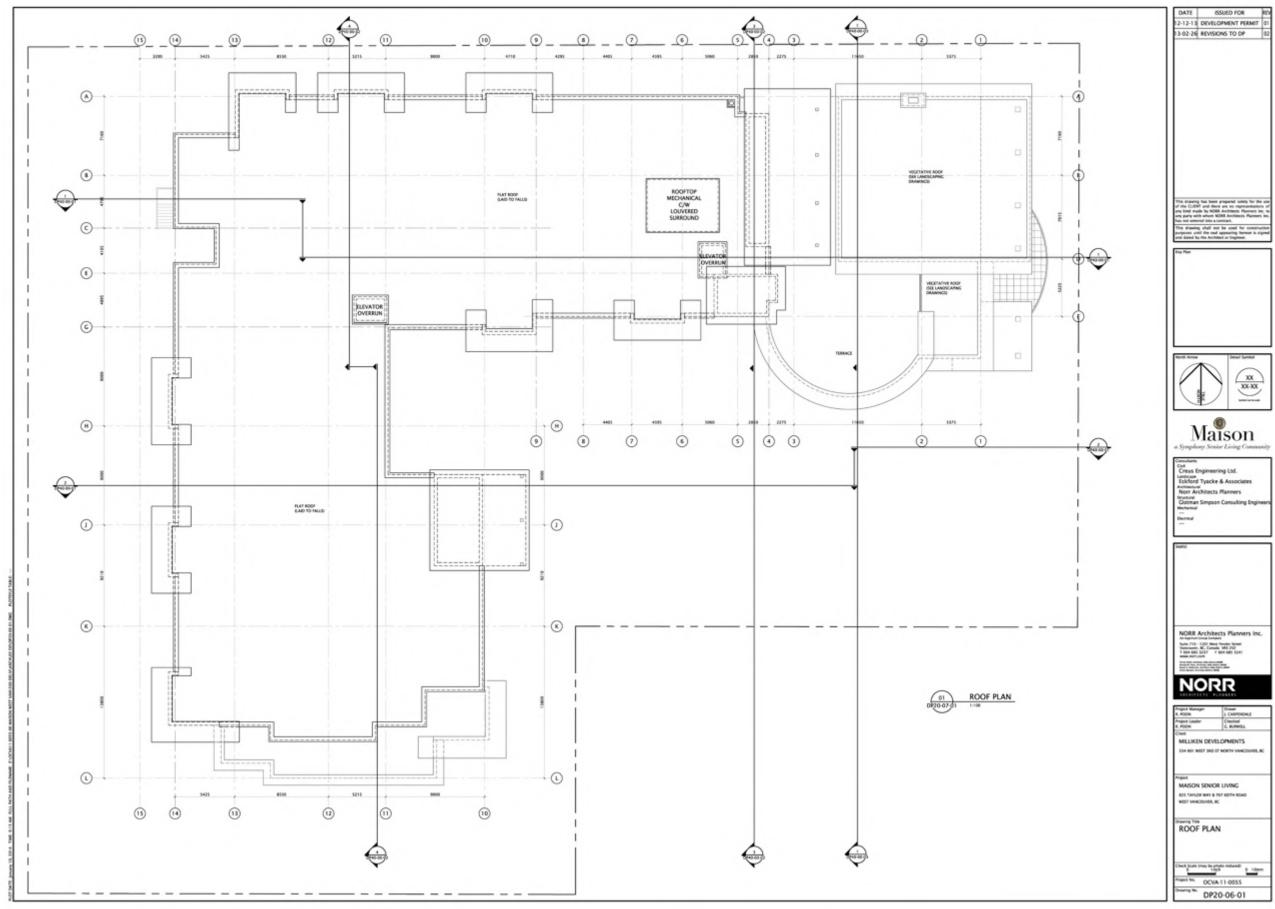




13-02-26 REVISIONS TO DP 02
This drawing has been property addity for the real first the County to State are party and the second resist before the second second second second second resp party with whose SOEA Architects Plantary Iou. Real carefared with the SOEA Architects Plantary Iou. Real carefared with a mole and for constructions and party second second preserving formation is drawed and default of the Architect of Uppreset.
And Arman
Maison a Symphony Senier Living Community
Cress Engineering Ltd. Lethord Eckford Tyacke & Associates Association Structure Capture Simpson Consulting Engineers Montana Simpson Consulting Engineers Dismad Dismad
Seate
NORA Architects Planners Inc. In anyani one unitary Star 21:20 End and Analy Star 1:20 End est Star Team and Star International Analysis International Analysis Interna
Project Manager L Down 8. POOR Cented 4. POOR Cented 4. POOR Cented 4. POOR Cented 4. POOR CENTER Center MILLIKEN DEVELOPMENTS 314-90: INET IND IF MORTH VANCOVER, INC
najest MASON SENIOR LIVING ast function way a tot estimation west revocavers, its Othering The FLOOR PLAN
RESIDENTIAL LEVEL 62- SUPPORTIVE LIVING
Project No. OCVA-11-0055 Desering No. DP20-04-01

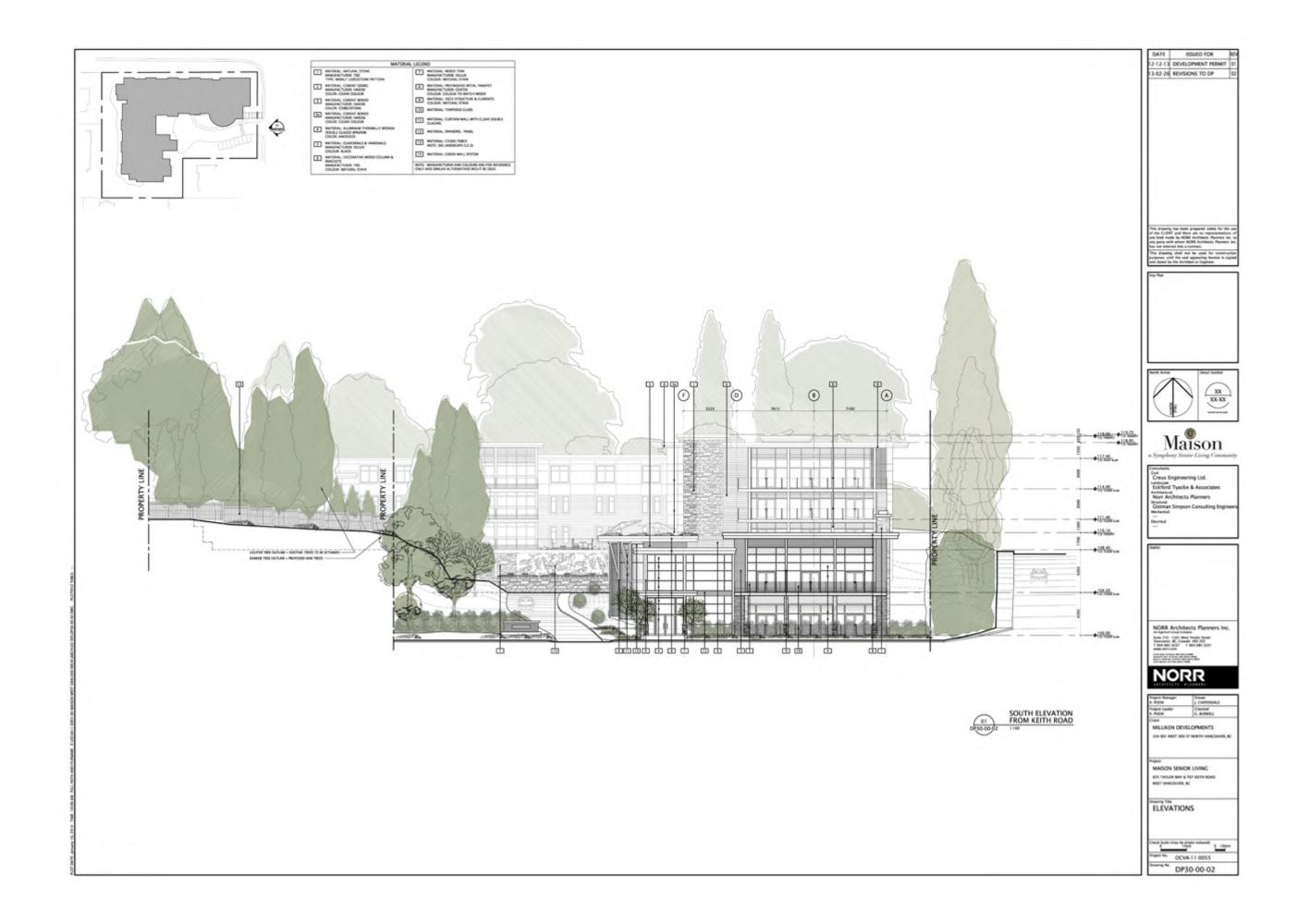


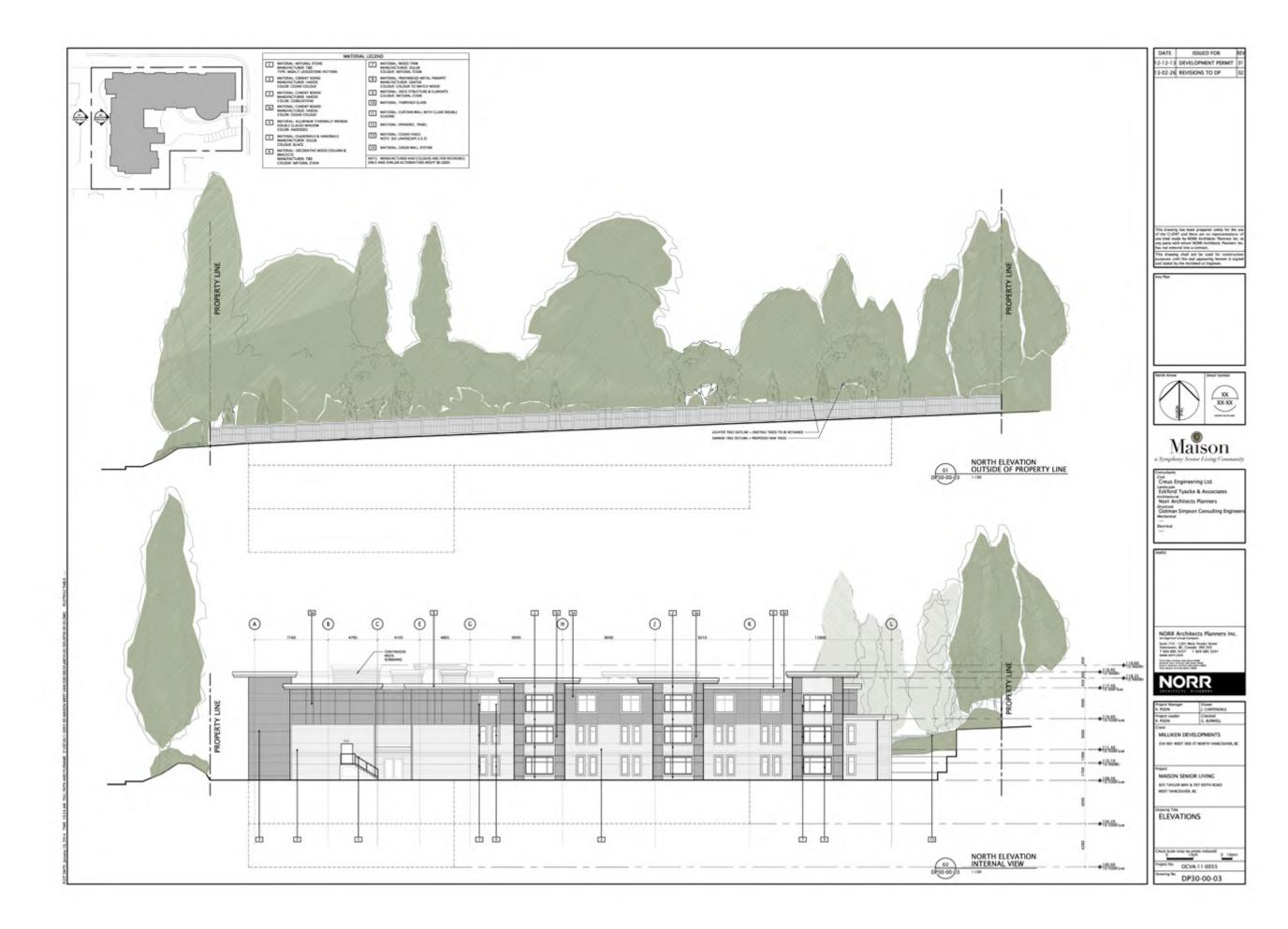
13-02-26 REVISIONS TO DP 02
The drawing his been property solely for the one of the COMP and these are on representations of any land malls by 1000 Architects Phases in the sole of the COMP and the Sole of the Composition that and statement this a context. The foreign and the sole of the construction proprises will the and appearing horses in signed and dataff by the Architects and appearing horses in signed
Err Plus
A Sympoleony Senior Living Community a Sympoleony Senior Living Community Constant Constant Constant Constant Automation Morr Architects Planners Southard Statematic Constant Simpose Consulting Engineers Market Morrison
Seato
NORR Architects Planners inc. Asymutric 10100 Internet, Science Anale Net 30 Internet, Science Anale Net 30 Internet, Science Anale Net 30 Internet Science
Projeck Nunseger Distant Contention Content
ADI TAFLOH WAY & TST KETYL KONO WEST WINGDOVER, BC OVERING THE FLOOR PLAN RESIDENTIAL LEVEL 03- SUPPORTIVE LIMING
Check Scale (may be phase reduced) in idease Project No. OCVA-11-0055 Desering No. DP20-05-01



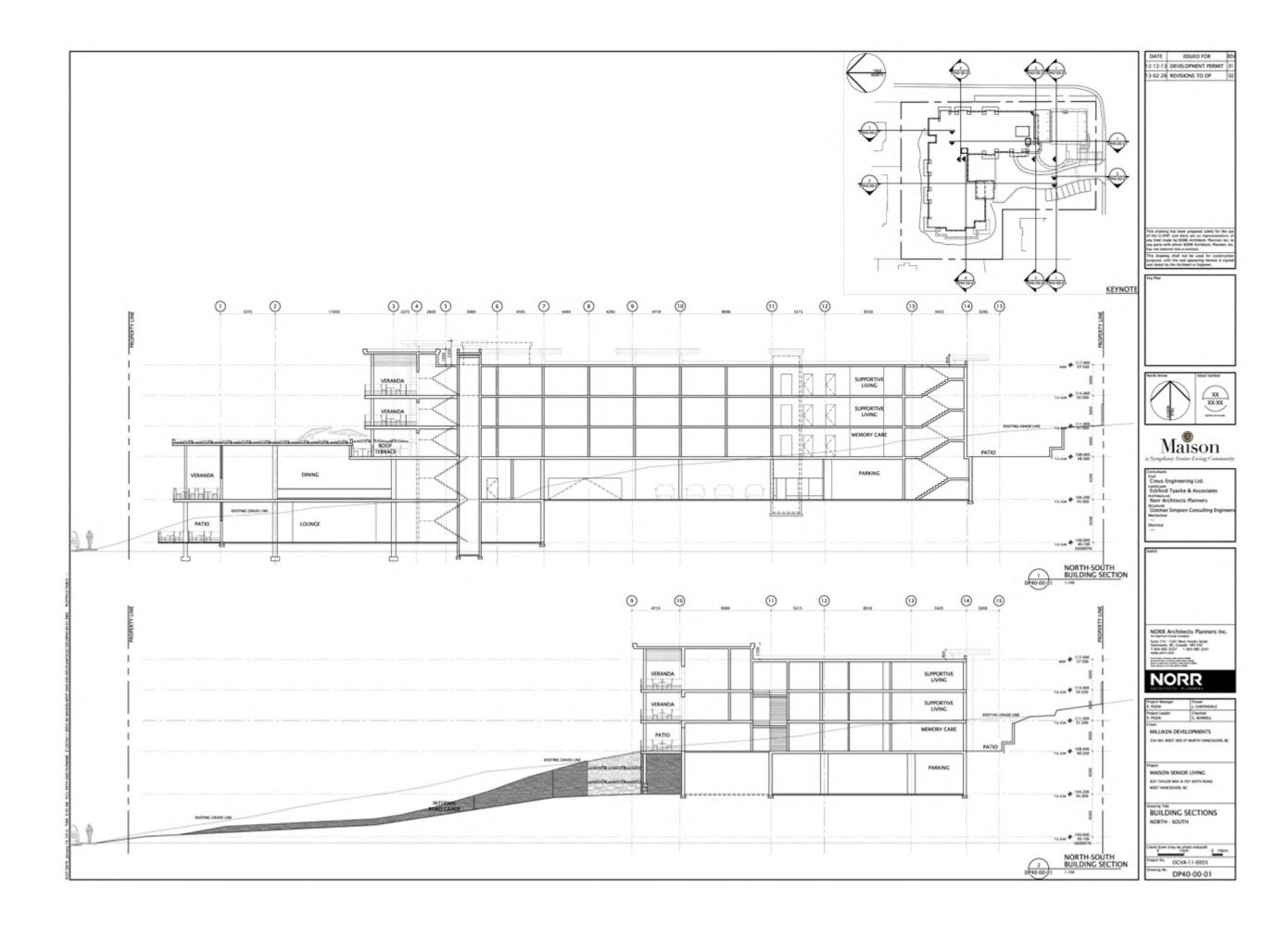
3-02-26 REVISIONS TO DP 02
This dispanse has been proposed solvin for the one of the CLOP and these are on separatedistic of any set of the set of the solution of the any party with when KOEK Architects Pleasary In- Kan or estimated their a constant. This dynamic shall not be used for construction and determine the the Architects of the source and determine the the Architect of Digmense.
North Arrow Detail Symbol
Maison a Symphony Senior Living Community
Cve Creas Engineering Ltd. Laduas Exklord Tyacke & Associates Astimicia Nerr Architects Planners Nerr Architects Planners Comman Simpion Consulting Engineers Momman Simpion Consulting Engineers Homan
Sealto
NCRR Architects Planners Inc. Anapara Gray Carpon San 727-122 (Second Second Se
NORR
Angest Manager Drawn R. POON J. CARPONDALE
Amjos Laudor Checked R. POON C. BURMELL
MILLIKEN DEVELOPMENTS 134-80 WEIT 380-17 NORTH VANCOUVER, BC
Projekt MARSON SENIOR LUVING ADI TANLOR WAY & TOT KETH ROAD WEDT WARDOWER, BC
ROOF PLAN
Check Scale (may be photo reduced)
Anion Ba
Drawing No. 0CVA-11-0055 Drawing No. 0P20-06-01

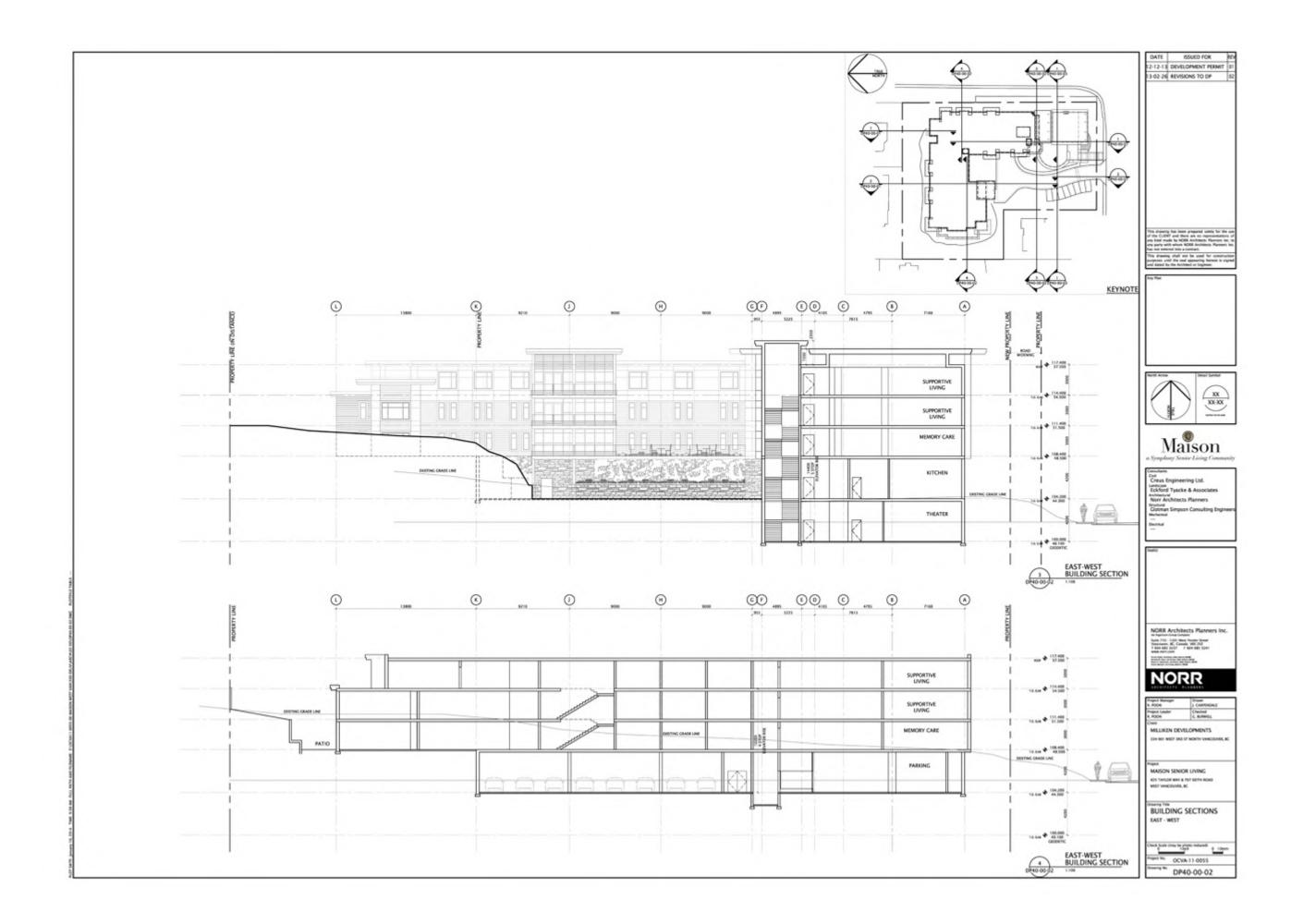


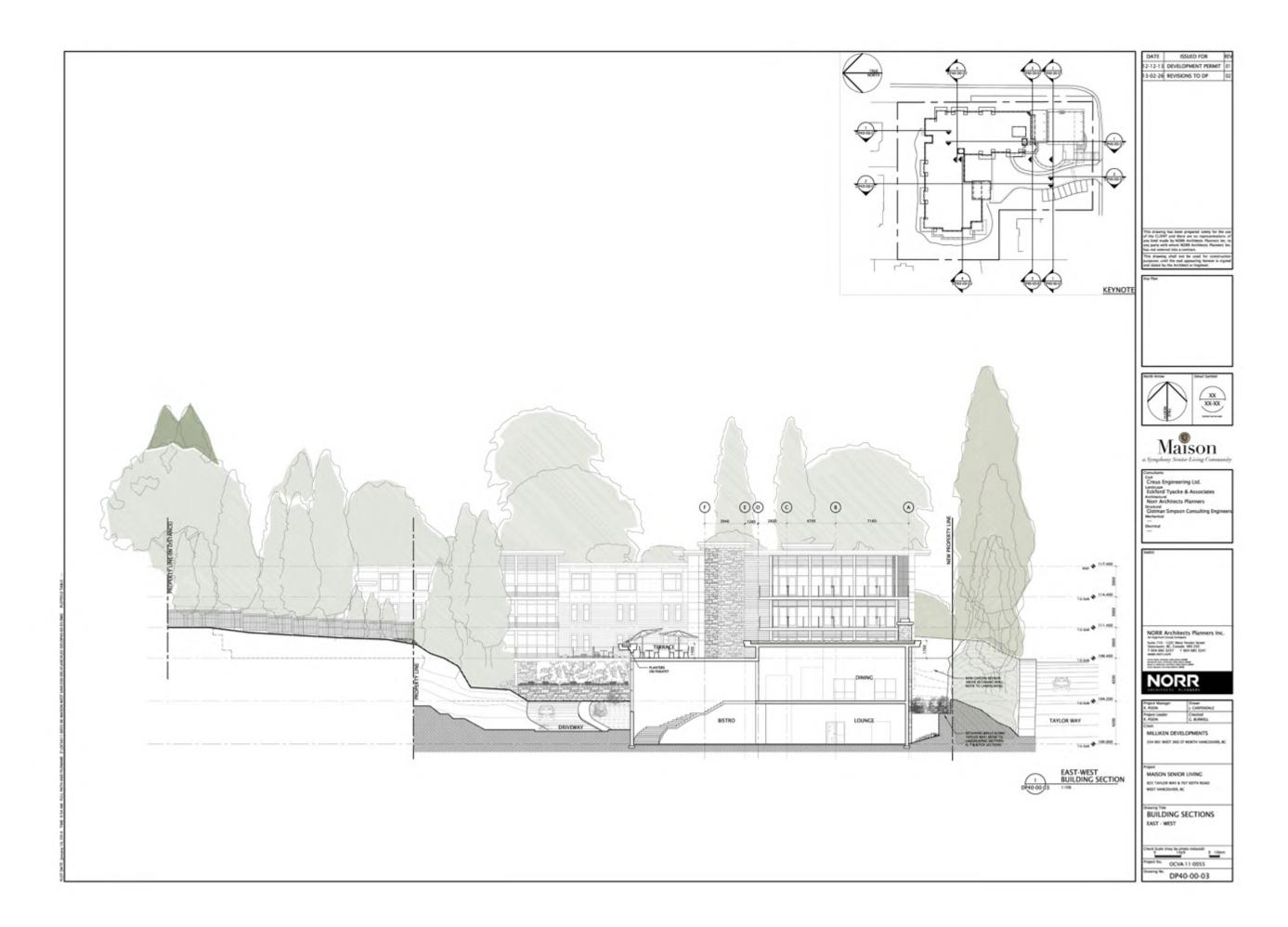



















RESIDENTIAL LEVEL 03 (SUPPORTIVE LIVING)

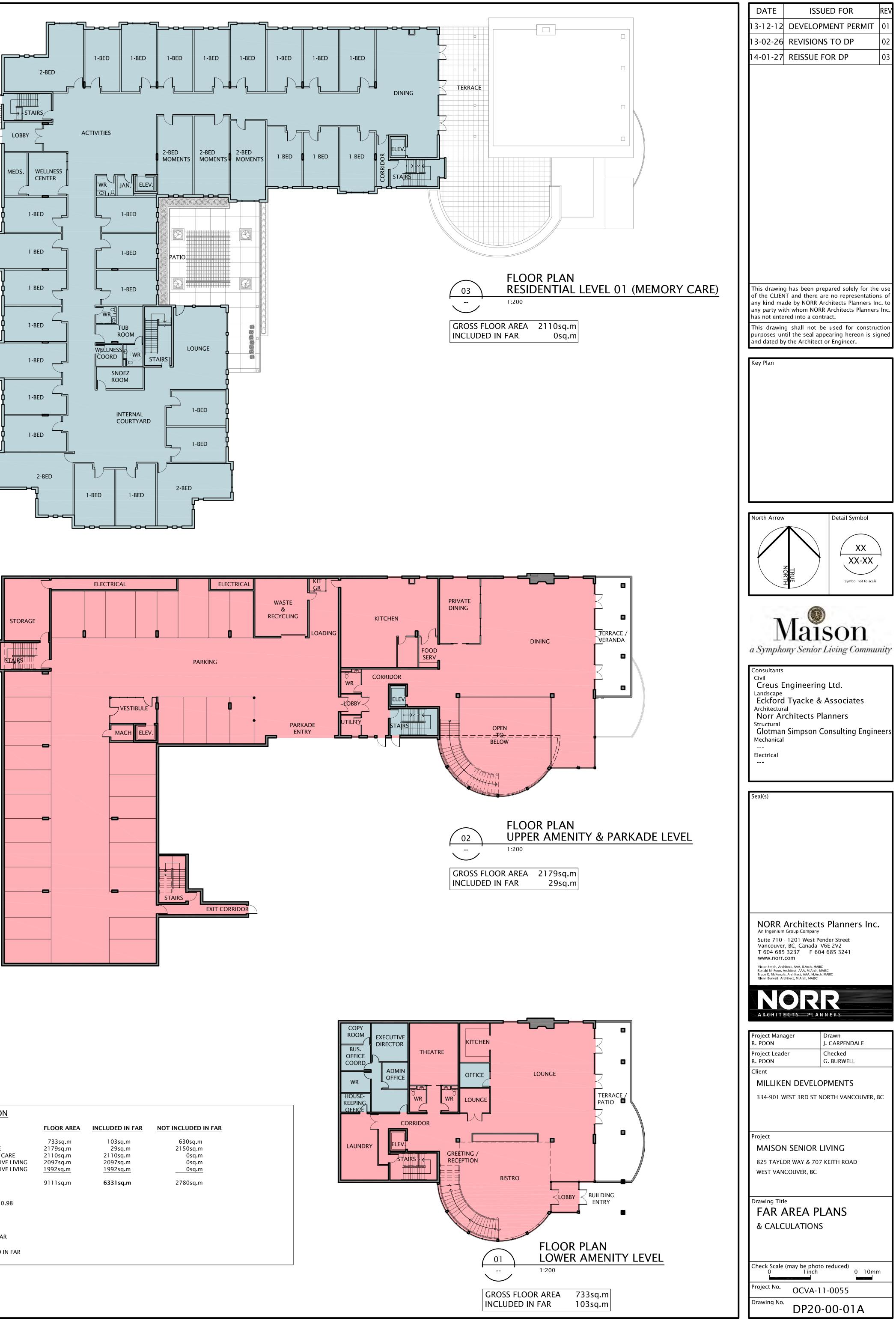
GROSS FLOOR AREA (EACH FLOOR) 1992sq.m INCLUDED IN FAR (EACH FLOOR) 0sq.m

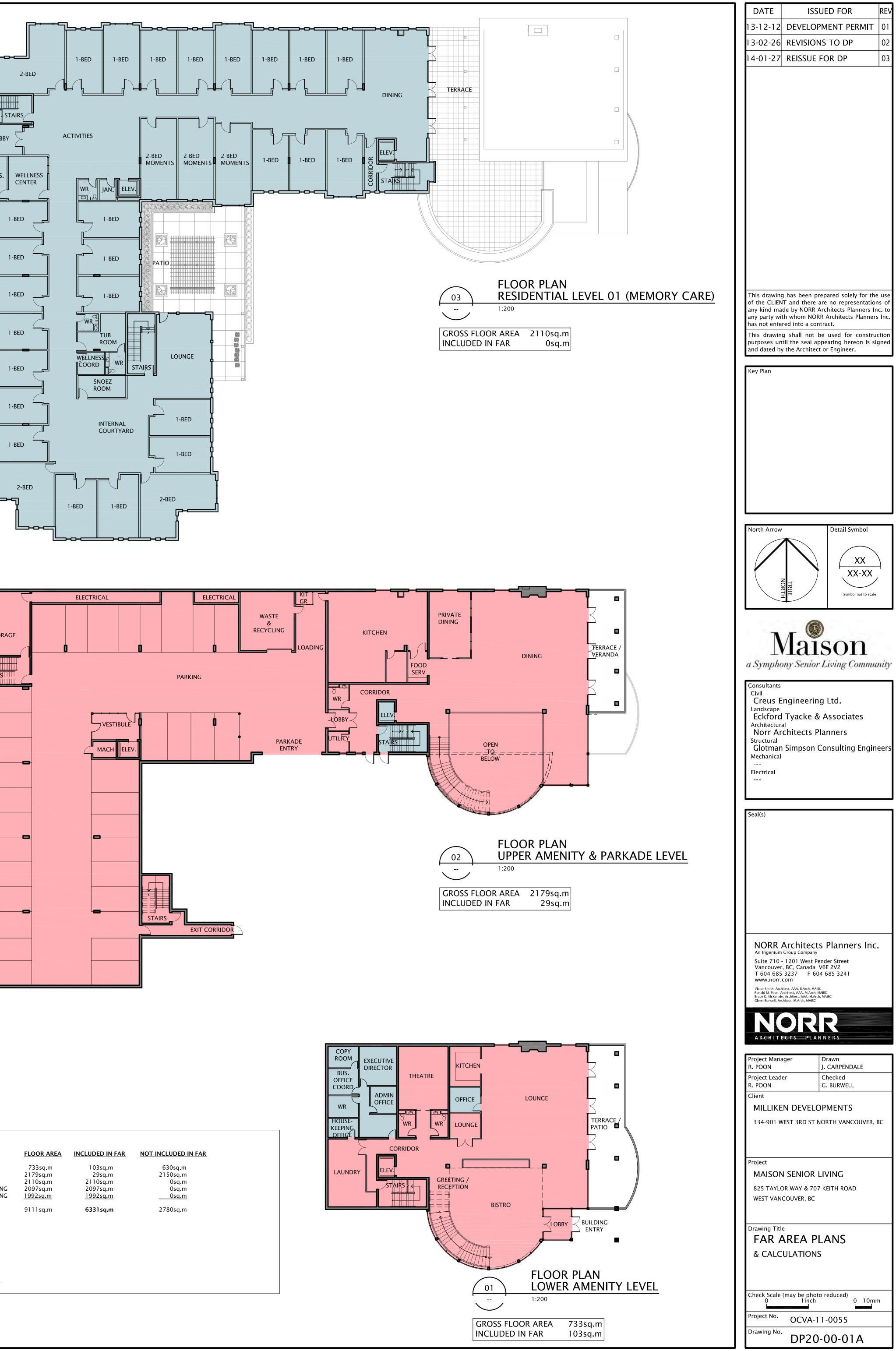



RESIDENTIAL LEVEL 02 (SUPPORTIVE LIVING)

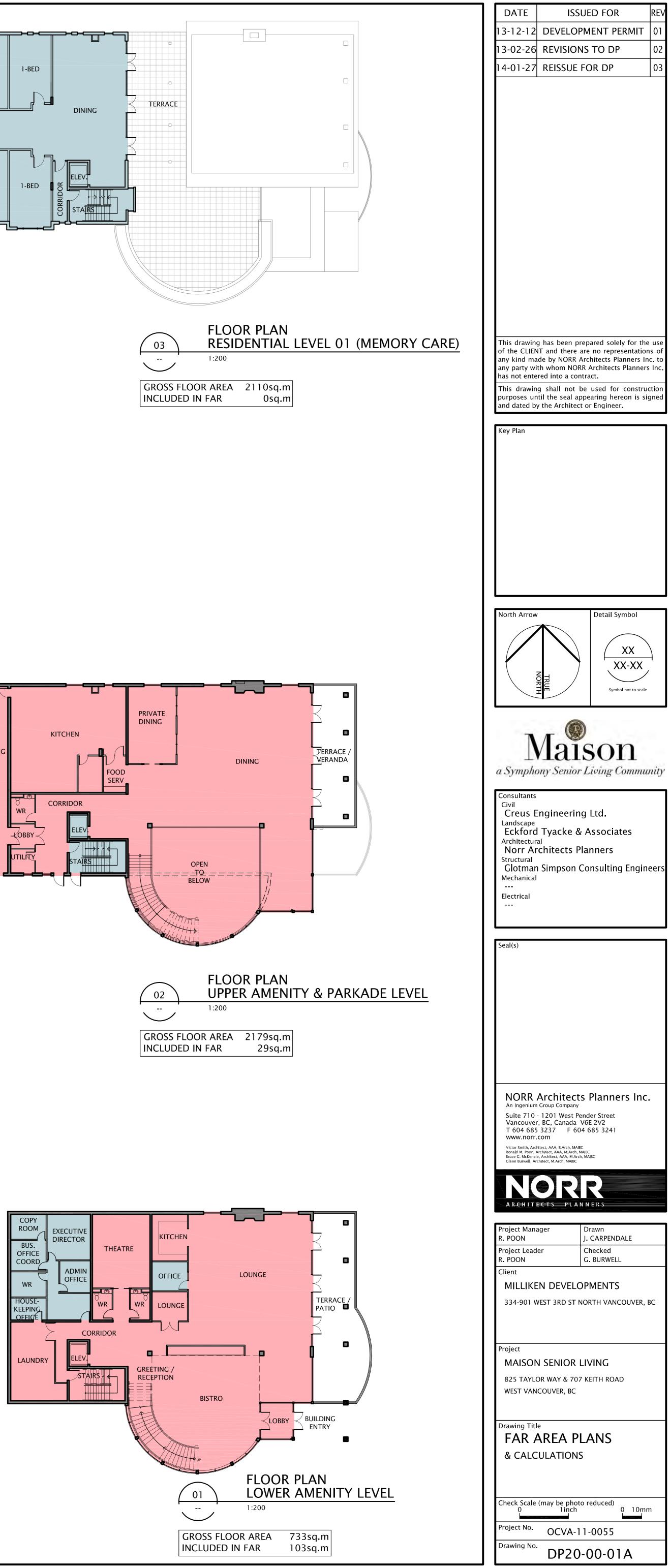
0sq.m

2097sq.m INCLUDED IN FAR (EACH FLOOR)









SECTION 4: LANDSCAPE DESIGN DRAWINGS

825 TAYLOR WAY & 707 KEITH RD for Milliken Developments

Legal Description: Address: 825 TAYLOR WAY & 707 KEITH ROAD WEST VANCOUVER, BC

eckford tyacke + associates

landscape architecture inc.

Owner: Milliken Developments Architect: NORR Architects Planners Inc.

Consultants: Electrical: Civil: Creus Engineering Ltd.

LANDSCAPE:

Sheet No.

L1.0 L2.1 L2.2 L3.0 L4.1 L4.2 L5.1 L5.2

1690 West 2nd Avenue, Vancouver . BC . V6J 1H4 t | 604.683.1456 f | 604.683.1459 w | www.etala.ca

Structural: Glotman Simpson Consulting Engineers Landscape: eckford tyacke + associates

RE-ISSUED FOR DEVELOPMENT PERMIT JANUARY 10, 2014

Sheet Name

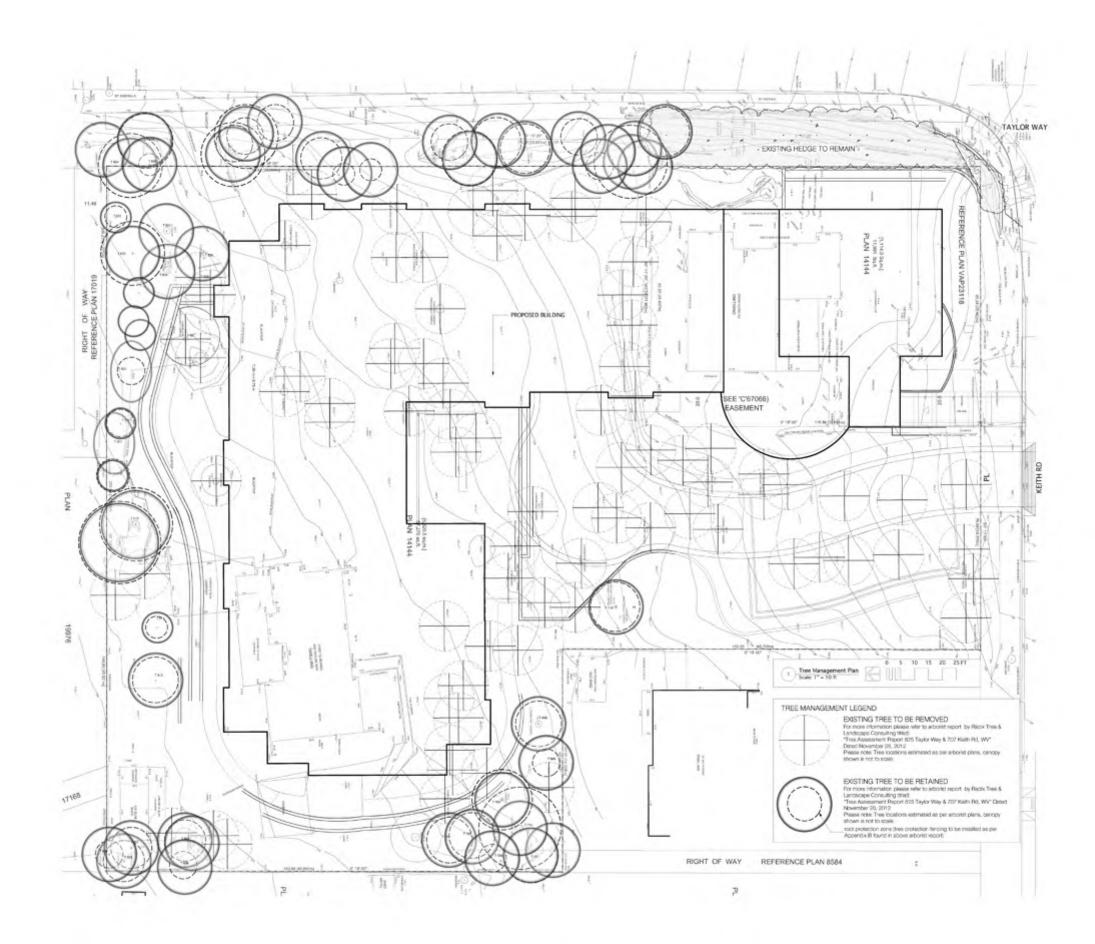
Tree Management Plan

Landscape Plan Landscape Detail Plans

Schedules & Notes

Landscape Details Landscape Details

Landscape Sections Landscape Sections



Normal M. Day Norman Nam 1 Addrifs (M. Garanamy 2 Vr2214 Uman 3 N2721 Garana Nama

 Same
 Same Holes

 Ro.
 (MM)
 Same Holes

 A
 (MM)
 Same Holes

 C
 SSM/1
 Same Holes

eta

Printeening Seat

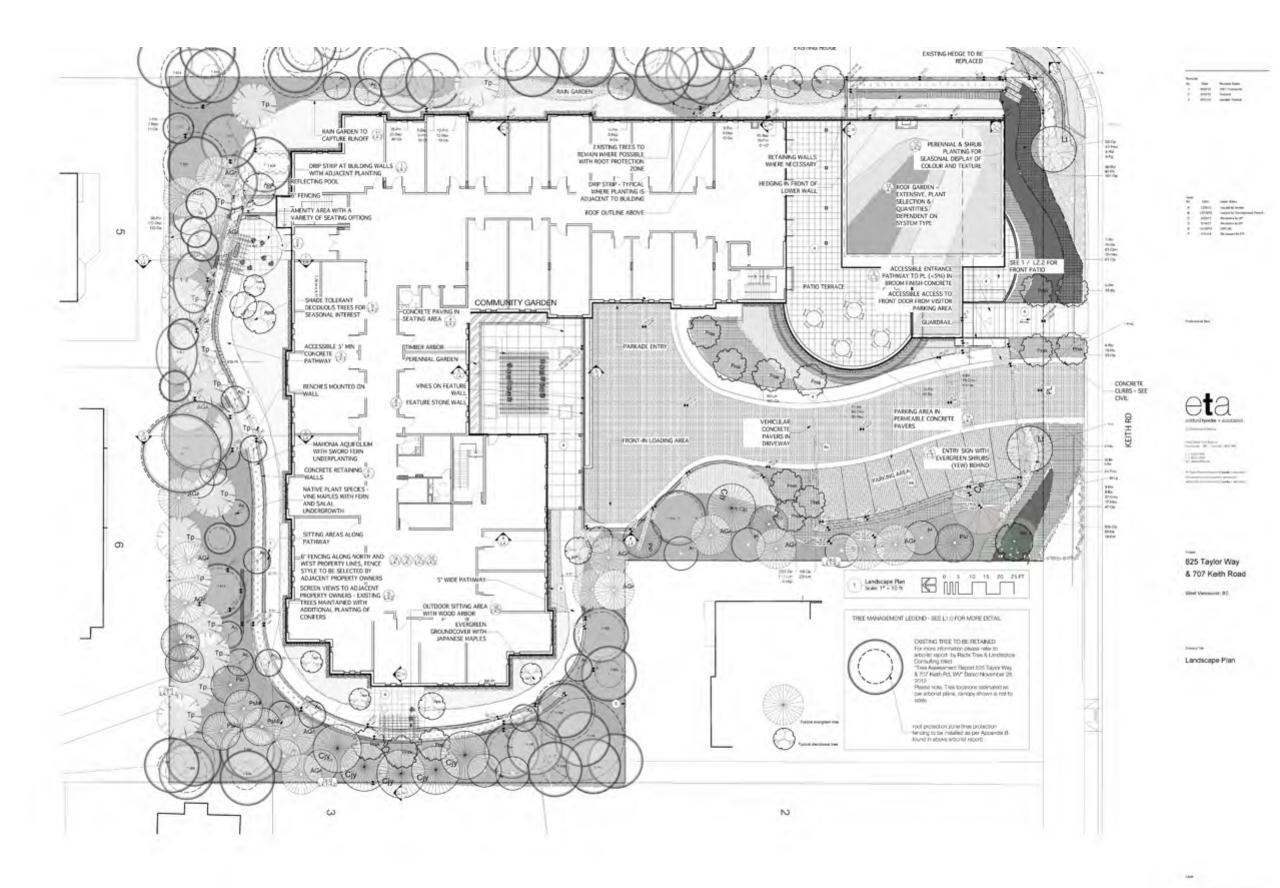
AD Not States States of States 1 AD - St 1 AD - St 4 AD - St

align factor pair and a second Taiper of the second s

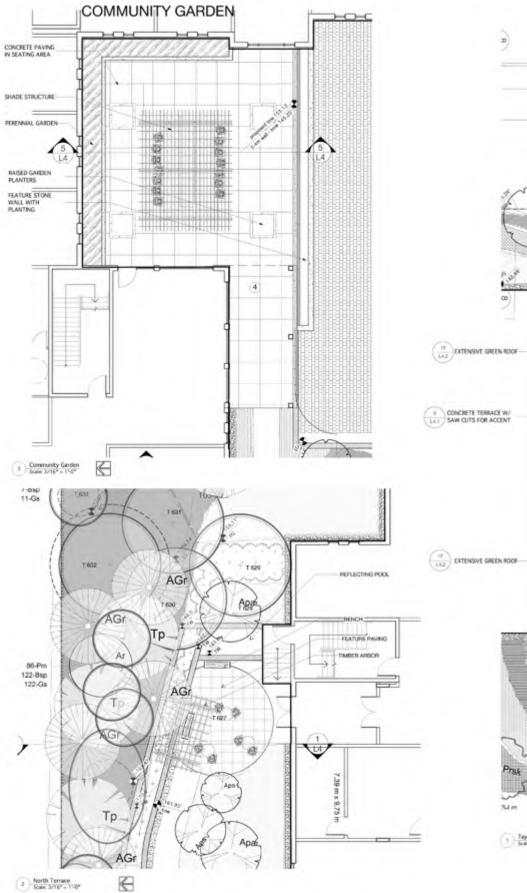
825 Taylor Way & 707 Keith Road

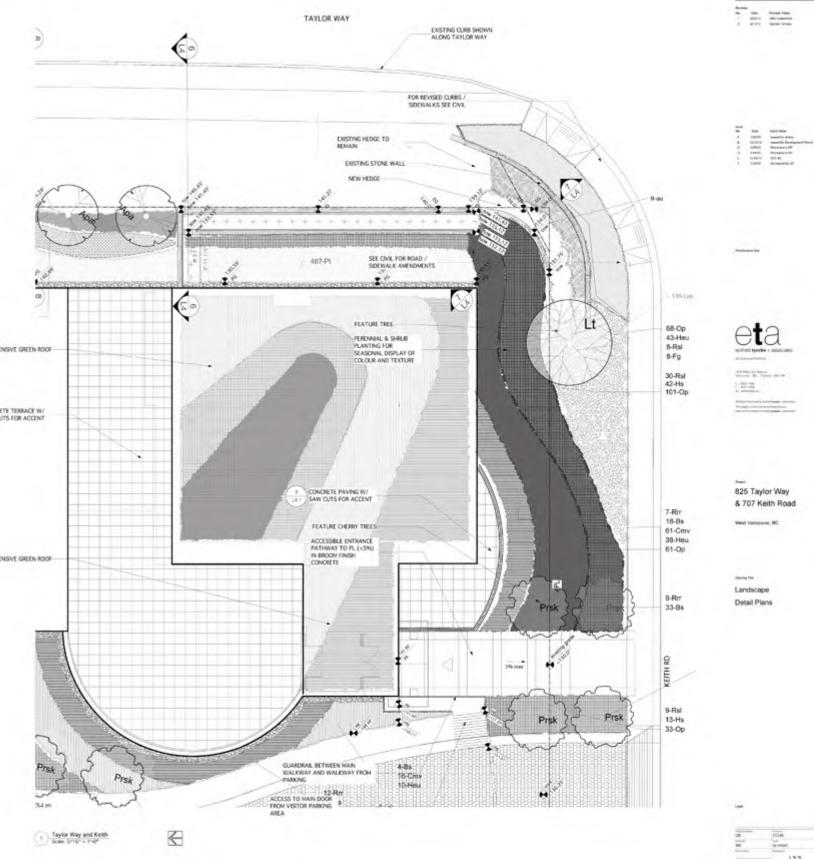
West Vancouver, BC

trangite Tree Management Plan









di 200 se sesse se sesse reser reser reser sesse se Not have strategy TOTAL Manual Annual Physical Strategy of the second

PRE	LIMINA	ty PLANT LIST	
THE THE	63		
ACA ID	QTY.	LATIN NAME	COMMON NAME
1110 21	0		
AGE	16	Appr circlesham	Wree Maglie
AG AG	19	Abice Grandia	Grand Fir
A 164 444	5	Aper palmatum attropurpureum "bloodgood"	Japanese Maple Bloodg
ANT AN	2	Aper palmatum 'Deahazuh?	Japanese Maple
	4	Ager palmatum Teirys/	Japanese Maple
Ce	2	Acer palmature Twentity's Red	Japanese Maple
A COURSE	10	Acer rubrum	Red Maple
X9777 6	1	Cedrus deodora	deador and ar
	1.0	Cryptomeria japonica "Vashino"	Yoshino Japanese Ceda
Pio	1.2	Landendron bulgefera Amold	Tulphree
Pa	6	Pezza ornerika	Serbian Spruce
2-2010 D 10	14	Prunue semulate 'lovergan'	Flowering Cherry
	1.1	Steventia perudocamella	Japanese Steventia
SOUND 15	15	These pleats 'Excelsa'	Western Red Codar
and and the		a sela la segura di seconda	The second second
548	URL PI	RENNALS, GROUNDCOVERS	
-	0		
5 3m	9	Arbutus unedo	Strawbery Madrone
000000016	59	Dergenia conditalia Dressingham White	Hearties! Dergenia
12 1 10	154		North Star borwood
SEREN	10	Biechnum spicant	deer fem
oppping	60	Carex conupla	slough sedge
COLUMN DRV		Carex morrouti "variegata"	Variegaled Japanese 5
CR3 Fg		Fotherpilla gardená	Dear Interplia
0 2	211	Gautheria shalon	Salai
Citi Same			Palace Purple coral belt
Happoor Hey	144		
110373		Hydrangea querufula 'anow queer' Heliolotischen sempervirens	Oakleaf Hydrangea
NESCED IN	80	Heleterchan sempervitens	blue out grass Common Name
ALC: NO.			
Grant Las	136		Spanish Lavondor
Committee La	238		Lightert
Mea		Mahoria agululum	fail Oregon grape
00	927	Ophiopogon planiscapus 'Ngrescene'	Black Mondo Grass
Ch. Pe	29	Prunue lauroceraeue 'Otto Lupker'	Otto Luyken English Le
2128	141		Swort Fem
(10604PL		Pachysandra torminalis	Japanese spurge
(+) RH	40	Rosa 'Radrazz'	Risochoul Rose
T. US RM	65	Rhododendron 'Snew Ledy'	anow lady the dodendro
+ The	22	Thise occidentalis emerged	emerald cectar
+ Yest	24	Tarus media 'rickei'	Angiojap Yew
NOT	TE ALL S	ANDROAPE TO CONFORM TO BC LANDROAP TO F A DROKEPENCY BETWEEN THE PLAN	E STANDARDS 7th ED. FOR

N NAME sininahan	COMMON NAME		
challend and	CONSIGN SAME	SCHEDULED SZE	NOTES
	Wine Magle	15 full height	full, bushy plants
Grandia	Grand Fir	3m10/66.0	bushy plants
beimatum attopurpureum "bloodgood"	Japanese Maple Bloodpood	2.5m/t6/06/0	multistemmed' bushy plants
palmatum 'Osahazuhi'	Japanese Maple	#7 sord.	multidemmed/ bushy plants
palmatum 'Beirys/	Japanese Maple	87 cord.	Bull lousity plants
salmatum Twentity's Red'	Japanese Maple	#7 cord	Bull bushy plants
noun	Red Maple	10cm-cal	7 Sm tail
an decedera	deador andar	3m 10/802/8	busty plants
omeria japonica "Yashino"	Yoshino Japanese Cedar	den 14/8/2/8	full and basily
endron bulgdera Arreld	Tulphee	Tom call 848	2m standardi full srowry matched
omorika	Serbian Spruce	3.5++4.948	Bull bushy plants
a serulata "kvanzan"	Flowering Cherry	from call.	full, bushy plants
a tia paoudocamellia	Japanese Steventia	4m 101 04/0	full bushy, matching provine
picata 'Excelua'	Western Red Cedar	Sen 10	
ALS, GROUNDCOVERS			
un unedo	Strawberry Madrone	#7 cord.	full, bushy plants
mie conditolie Breesinghem White	Heartieur! Dergonia	#1 cont.	full busing plants/ heavy
sempervises Vaterberg	North Star borwood	W2 cont.	ful plants, unclosed
num spicant	deer fere	#1-0018	full burly plants
simula	slough sedge	804	full hanty plants
morrowii 'veringete'	Variegaled Japanese Sedge	#1 cord	tor, overy perm
gilla gardonii	Dearf Istrerplia	#2 cont.	full busity plants
veria shafon	Salai	#1 cont.	M/ bushy plants():)
era micrantha 'Palace Purple'	Palace Purple coral bells.	#1 sort.	full busity plants
rigea quercificia 'anno queen'	Caninal Hydrarigna	43 101	full busity plants
otikhon sempervirens	blue par grass	47 cord	full bushy plants
Name	Common Name	Scheduled Line	Netwo
vouia atoochan	Spanish Lavondor	#2 cont.	staked
e mutcari 'Royal Purple'	Lindurt	#1 cont	
ria aquilidam	Sall Oregon grape	#D sort	full bushy plants
pogon planiacapus "Nigrescene"	Black Mondo Grass	#1 cont	full busing plants
a laurocensus 'Otto Lunker'	Otto Layken English Leurel	45-001	full bushy plants
Schum munitum	Sword Fem	#1 cont.	Bull bushy plants
vandra tominalia	Japanese spurge	#1 cont	full bushy plants
'Radraty'	Kunchend Rose	43	full bushy plants
odendron 'Snew Lady'	anow lady mododendron	#2 cont.	full, bushy plants
occidentalis smaragd	emerald coder	1.2m/M 66.0	full bushy plants
media 'rickai'	Angloiao Yew	1,21/262	full bushy plants
	contraction cardin		or well band

CONTRACTOR TO ANNAULT TO DEVICE TO AN ANY ANTENNA. TO ARROND DE VICES CONTRACTOR DE VICES TO ANY	ALL PLANTS TO BE NUR ALL PLANT MATERIALS TO BOSLA/BOLNA STAN	AND LABOUR TO CONF.	of the	BUDS TO HAVE 2" MULCH LARER plan writing CONDITING OF CRIGAN COMPOSITED BURK APPLIED.
Benders General Landers and Section 1999 Contraction 1999 C	CONTRACTOR TO ARRIVE	NGE FOR INSPECTION A		SYSTEM - SHOP DRAWINGS ARE TO BE PREPARED BY AN IABC CERTIFIC
Soot States and use in the section of the states of the st				
Contractions of an end of the second				POLICIPHO DUBLI MITHL COMPLETION.
BADE BUTTHEL BADE BUTTHEL SCIDENDE AND SAUL WITHLALLY THE FROM BADES BUTTHEL SCIDENDE AND SAUL WITHLAL W				CONTRACTOR NO RECEIPT INSTITUTE I VERY MERINARY ON IN ANT
NODE INCLUDES INCODEY AND ANTER INVESTIGATION INCODES OF ANTER INTERIOR CONCENTRATION AND INCODES OF INCIDENT INCODES OF ANTER INCIDENT INCIDENT INCIDU		Concernance and other little		
NODE INCLUDING VOCONT ALL THE INVESTIGATION DOWNLOW IN AND INCLUDES AND INFORMATION AND INFORMATION AND INCLUDES AND INFORMATION AND INFORMATION AND INFORMATION AND INFORMATION AND INFORMATION AND INCLUDES AND INFORMATION AND INF	COOLINE MEDIA DAMAS	WETLALLY FREE FROM	0.0000	CONTRACTOR TO PROVIDE COPY OF 506, TEST TO LANDSCHIE
Ander Begenererdourcieller Ansling i und instructionen de Calendaria, and i metalinen berechtigte de Calendaria, consultationen de Calendaria, i und i de Calendaria, and i metalinen de Calendaria, i und i de Calendaria, and i metalinen de Calendaria, i und i de Calendaria, i und i de Calendaria, and i de Calendaria, i und i de Calendaria, i und i de Calendaria, and i de Calendaria, i und i de Calendaria, i und i de Calendaria, and i de Calendaria, i und i de Calendaria, i und i de Calendaria, and i de Calendaria, i und i de Calendaria, i und i de Calendaria, and i de Calendaria, i und i de Calendaria, i und i de Calendaria, and i de Calendaria, i und i de Calendaria, i und i de Calendaria, and i de Calendaria, i und i de Calendaria, i und i de Calendaria, and i de Calendaria, i und i de Calendaria, i und i de Calendaria, and i de Calendaria, i und i de Calendaria, i und i de Calendaria, and i de Calendaria, i und i				
Are right waterbegen description Are right waterbegen description Renders Generation Renders Generation <				
Bit State T 143 Concernance of the State S			OWER OWER SOme (1.27).	RECOMMENDATIONS FOR BOTH LAURILAND PLANTING BEES.
ABOVERS GROWND, MERNE HALL, CONFORM 10, MERNE HENRED, MERNE HALL, CONFERD 4, JANUER 10, MERNE HALL, MERNE	ANY DEBYES AND FOREIG	WOMOTS.		COMPARIANCE TO APPROVE SOL DEPOSIT INTERACTION. THE DOOR
THE SECOND IS JUST COLOR OF THE SECOND CLUB CAMPAGE SECOND STATES OF THE SECOND CLUB CAMPAGE SECOND STATES SECOND STATES OF THE SECOND	a monome concerned and	The distance of the second second	A REAL PROPERTY AND AND AND	
Standard, Hondard, Saward, Hondard, Coler Cole In O Linki, L. Mall, Lancouldy Takes T. Las. 1 of the Standard Data Hondard Data Standard Data Hondard Data Standard Data Hondard Data Standard Data Hondard Data				
consume and built instruction and built of the second a	Perfection sets rules	COMPANYING INCO	to starte a meretal	
Table T TABLE T TABLE T TABLE TO ALL STANDARDING CONTINUENT OF MODULE RINTTEN 11 YAAR SIMPLATION OF DALL TEXTURE I TOURING CONTINUES CONTINUES An EXCEPTION OF MALE THE TOWN HOW OF DALL TEXTURE I TOURING CONTINUES CONTINUES IN TABLE THE TOWN HOW OF DALL An EXCEPTION OF TOWN THE TOWN HOW OF DALL TEXTURE I TOURING CONTINUES TOURING CONTINUES INTO THE MODULE I TOUR HOW OF TOWN THE TOWN HOW OF TOWN THE TOWN HOW OF TOWN THE TOUR HOW OF TOWN THE TOWN HOW OF TOWN THE TOUR HOW OF TOWN THE TOWN HOW OF TOWN THE TOUR HOW OF TOWN THE TOWN HOW OF TOWN THE TOWN HOW OF TOWN THE TOWN HOW OF TOWN THE TOWN HOW OF TOWN THE TOWN HOW OF TOWN THE TOWN HOW OF TOWN THE TOWN HOW OF TOWN THE TOWN HOW OF TOWN THE TOWN HOW OF TOWN THE TOWN HOW OF TOWN THE TOWN HOW OF TOWN THE TOWN HOW OF TOWN THE TOWN THE TOWN HOW OF TAUL CONTINUES HOW OF TOWN THE TOWN THE T	GROWING MEDILAN BHAL	L COMPORE TO LEVEL 1	"WELL-GROOMED"	
II BINLING THE LOCATIONS OF ALL BENCHES OF ALL BENC				
Total Interface In			9.	
Total Institute of Part (1998) And (1998)	IT SHALL POSSESS THE P	OTTOMING OTHER		seconditions.
Nuclear Links (Links) Links (Links) (Links (Links) (Li	TEXTURE:			AN INDEPENDANT SOIL TEST TO BE PROVIDED 1 WEEK PRICE TO END.
State Lands There Solars and Statutus SOLE SERVER President Solars Solars and Statutus SOLE SERVER President Solars So	"COARSE GRAVEL & AND	OR THAN 1 SHARE SHE SHE	ALLER TRAN ADDITIS -0-1%	
The Large Shares			T-6AV 40mm) 0-5%	
Dirt // Area in twee sub-means and means in the sub-means and means and m		DOmm ANE/ BAALLER		SOBS REPORT.
There is dones 1-2615 Invalid instructions Invalid				AND ADDRESS BALL
Curr Back_Dit Tree 15 come 30 com Curr And Golf Contents 15 com Contract Contents 15 com Contents 15 com Content		Drive MHO BAMULERI		
Outrino BLI DOBRINE MARANESS Autor Solution Solu		Minute College		
GRAVACE CONTEXT: 5 - 1914 GRAVED CONTEX GRAVED CONTEX GRAVED CONTEX GRAVED CONT				
Analysis 5: 5: 5 PARAMETER FIRED, ACTIVE BULL BE BLOCH TWAT HIG TELEPHOL WATERS PARAMETER FIRED, ACTIVE BULL BE BLOCH TWAT HIG TELEPHOL WATERS PARAMETER FIRED, ACTIVE BULL BE BLOCH TWAT HIG TELEPHOL WATERS BLOCHTER FIRED, ACTIVE BULL BE BLOCH TWAT HIG TELEPHOL WATERS BLOCHTER FIRED, ACTIVE BULL BE BLOCH TWAT HIG TELEPHOL WATERS BLOCHTER FIRED, ACTIVE BULL BE BLOCH TWAT HIG TELEPHOL WATERS BLOCHTER FIRED, ACTIVE BULL BE BLOCH TWAT HIG TELEPHOL WATERS BLOCHTER FIRED, ACTIVE BULL BE BLOCH TWAT HIG TELEPHOL WATERS BLOCHTER FIRED, ACTIVE BULL BE BLOCH TWAT HIG TELEPHOL WATERS BLOCHTER FIRED, ACTIVE BULL BE BLOCH TWAT HIGHT BULL BULL BULL BULL BULL BULL BULL BUL				
BARANCE PRICE, ADDA BALL, BE BLOF THAT HO TENEPOLY UNTITS BARANCE PRICE, ADDA BALL, BE BLOF THAT HO TENEPOLY UNTITS BARANCE DE LE CONTRACT DE	ORGANIC CONTENT. 3-1	one		SUBGRADES PROVING THE WORK.
Building Les Nouris (Precountion Howard, Let Nouris Touris Construint) All Precountion Precounting All Preco	Acidly (pr) 1.2-1.0			BAREDATELY REPAIR DRIVINGE RESIL TING FROM FAILURE TO EXERCI
VIDE IS IN INJURIES APTER AFTER AFTER AFTER AFTER OF ACCERTANCE OF ACCERTANCE APTER IN THE ISOLANDICAL SUPPORT OF INTERNATION. ALL, PREVAND DIR IN ACCERTANCE APTER INTERNATION ALL PREVAND DIR INFORMATION ALL PREVAND A				SUCH PRECAUTIONE AT INC COST TO THE OWNER.
HEAVY TWO OF IMPRATION. EXAMPLES TO LITERON. EXAMPLES IN LITERON. EXAMPLES INTERON. EXAMPLES INTERON. EXAMPLES INTERON. EXAMPLES INTERON. EXAMPLES INTERON.				ALL DESCRIPTION OF ALL ADDRESS AND ADDRESS TO A DREAM AND ADDRESS
Additional BGS, (DPTH TO BE AS PER THALL T & 3.35 OF THE LIVE BGUN BANANDERS			OF MODIFIATE TO	
STANDARDS STANDARDS STANDARDS STANDARDS STANDARDS STANDARDS STANDARDS STANDARDS STANDARDS STANDARDS STANDARDS STANDARDS STANDARDS S				
Land Dr. Auff TRADD, Co. 0 Deviation, Tre Download Trades Construction to Construction to Construction to Construction to Construction to Construction Constructin Construction Construction Construction Constructi		FRE AS PER DABLET &S	SIS OF THE DOLE BOLING	
Our prevent subjects three of the contraction or subjects three of the contraction or subjects three of the subject of the contraction is to vitility at Linux to Contract when the case at a subject of the contraction is to vitility at Linux to Contract and the contraction of the subject of the contraction is to vitility at Linux to Contract and the contraction of the subject of the contraction of the contraction of the contraction of the contraction of the subject of the contraction of the contractio of the contraction of the contraction of the contract	a concentration of the second			
Non-File Non-File Non-File Variable Ser Ser Ser		Over prepared	Over shucknes or	PRECIDENT. THE CONTRACTOR IS TO VERIFY ALL PLANT COUNTS AND
UHRER NO.1 (1995) 100 10° 10° UHRER NO.1 (1995) 100 10° 10° UHRER NO.1 (1995) 100 10° 10°		subgrade where the	where the subset drame.	INCEPT CONSULTING OF ANY DISCREPENCY.
UNICE REVENUE 24* 24* UNITE RECOVERY 44* 4* UNITE RECOVERY 4* 4* UNITE REVENUE 4* 4*		subsoli drains rapidly	poorly	
UNICAT REVENUE 0° 2° UNICAT REVENUE 0° 4° UNICAT REVENUE 0° 4° UNICAT REVENUE 0° 4°	TREES NOW PER TREES	14	M*	
Lean-Hot Britovito 6, 6, 6,		247		
TRAINING RINGYLED 6. 6.				
the second on the designed on the second secon	DOM: NOT BRIGATED	*	F	
	NOR CONTRACTOR & OF CR	ACCRED AT THE OF BUR	CONTRACTOR CONTRACTOR	

	SITE FURNISHINGS & MATERIALS						
	DESCRIPTION	\$426	MODEL	MANUFACTURER	HIGHLIGHT	COLDUR	QTY
1	CUSTOM BENCH				wood	to match building	5
	DENCH SEATING	variety	Scarborough	Landscape Forms	metal		-
3.1	WOOD FENCE	6.1		Custom		to match building	
3.2	WOOD FENCE	6.1		Custom		to match building	
	CONCRETE PAYING - BROOM FINISH			Custom	concrete	retural	
	CONCRETE PAYING - VEHICULAR						
Ga .	PAVERS - VEHICULAR	varies	Standard	Abbetaford Concrete	herringbone	varies	
(b)	PAVERS - PERMEABLE VEHIC.	varies	Aquapeve Standard	Abbetaford Concrete	varies	varies	
	GRASSPAVE	-					-
8	DRAN ROCK IN DRIP STRIP						

Rodan Ro Dela Renar Isata 1 601/2 (RC Camura 2 97/1/2 Gener Terres

 Num
 State
 State
 State

 R
 Otro
 Name/Or solve

 B
 Otro
 Name/Or solve

 B
 Otro
 Name/Or solve

 C
 Otro
 Researce OF

 C
 State/Or solve
 Researce OF

 C
 State/Or solve
 Otro

 C
 State/Or solve
 Otro

 C
 State/Or solve
 Otro

 C
 State/Or solve
 Otro



Puters and lost

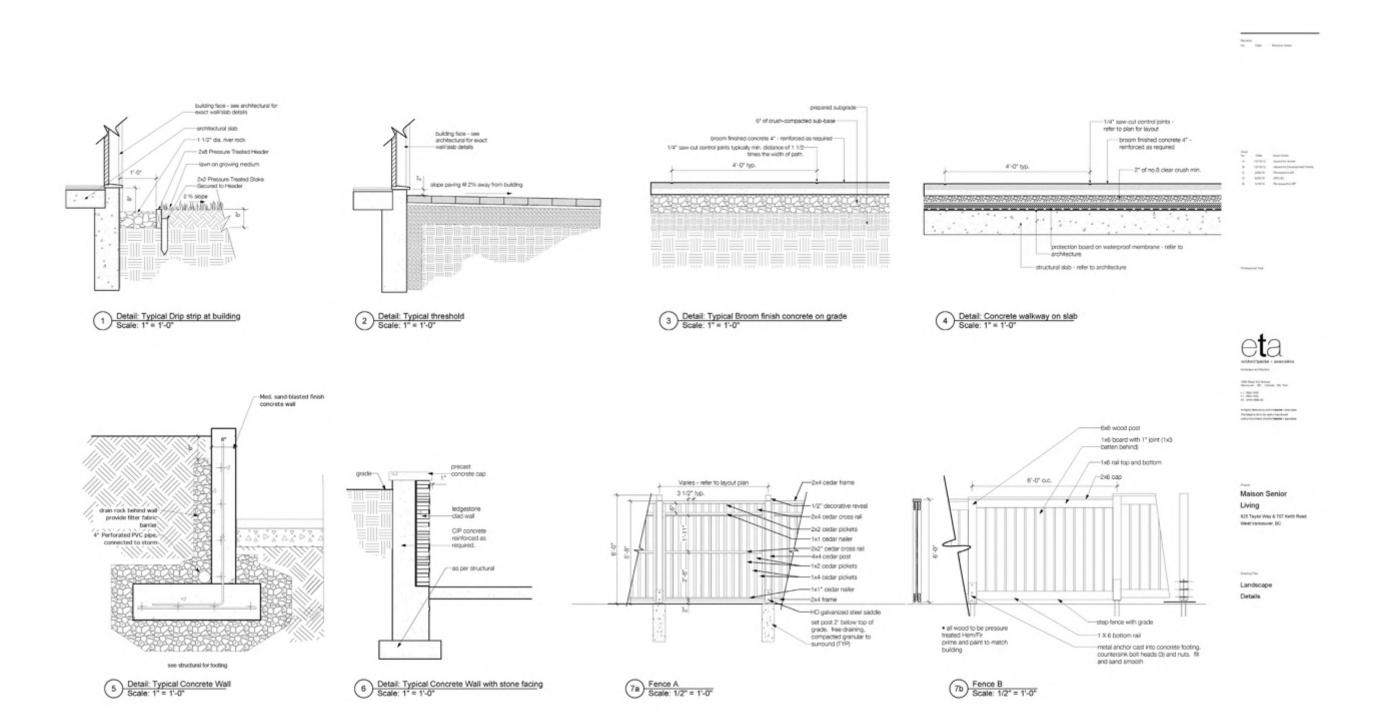
825 Taylor Way & 707 Keith Road

West Vancouver, BC

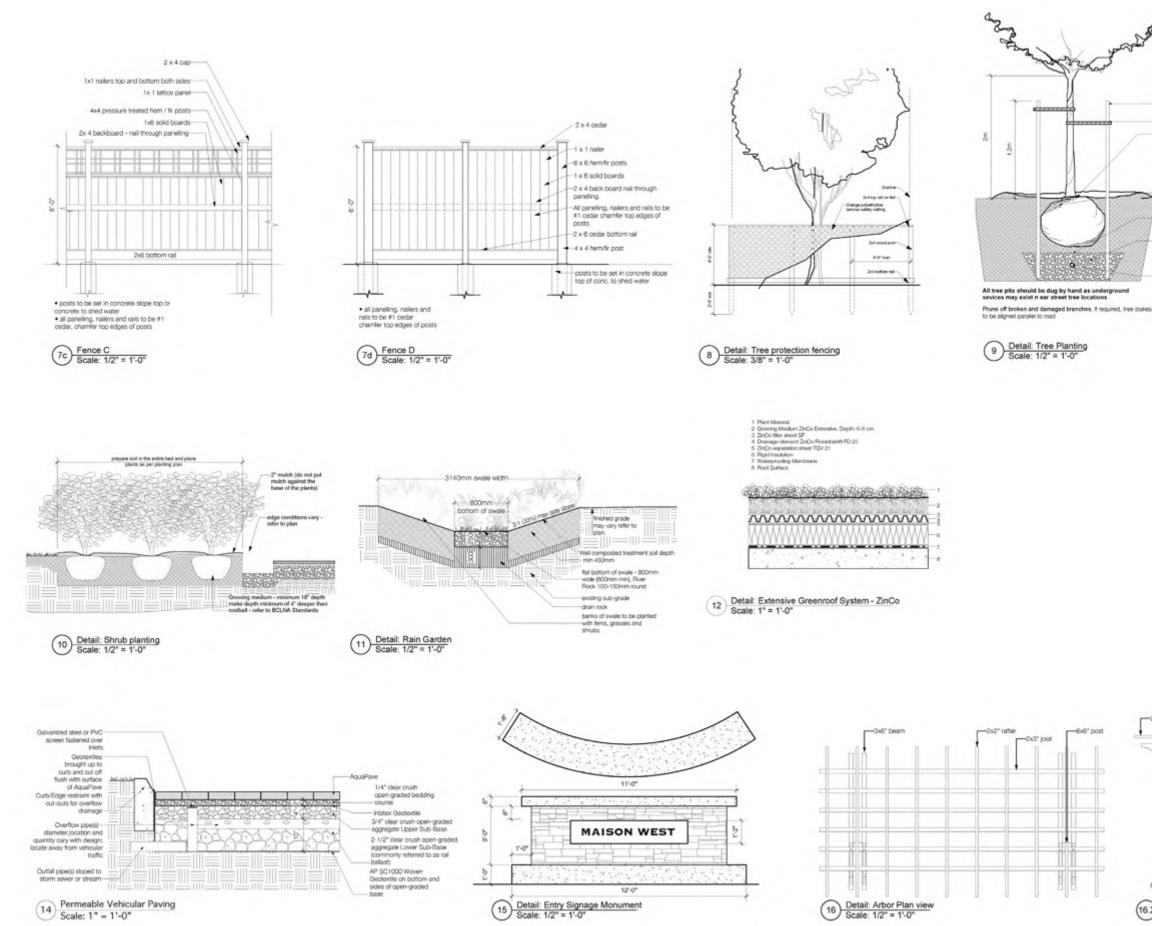
Orawing Title Schedules & Notes

Legel









Two pressure treated hem/fir 2" diametre woodstakes, 6'-6" in length Ties: "Arbour Tie " or

Low sauce: 4" of soil around tree circumference to form a shallow bench to prevent water nun-off. Soil over the rootball shall not exceed 1" in depth.

Place 3" of bark mulch over tree pit circumference Bark mulch shall not be in contact with the trunk

Roll back top 1/3rd of burlap. Remove all plastic tie ated burlap or container materials

Non woven geotextile

-1" clear crush gravel

4" (100mm) Perforated Drain Line to connect to StormSewer



Normal State Astronomical

Diffs Interfaces CPUTP Interaction CPUTP (CPUTP Interaction CPUTP (CPUTP Interaction CPUTP (CPUTP INTERACTION CPUTP) CPUTP INTERACTION



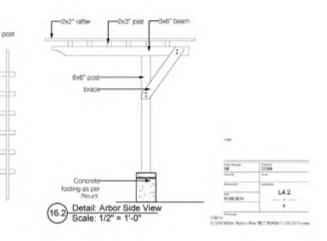
Weil Find Die Annue Marchane MC, Tanana Wei Sim 1

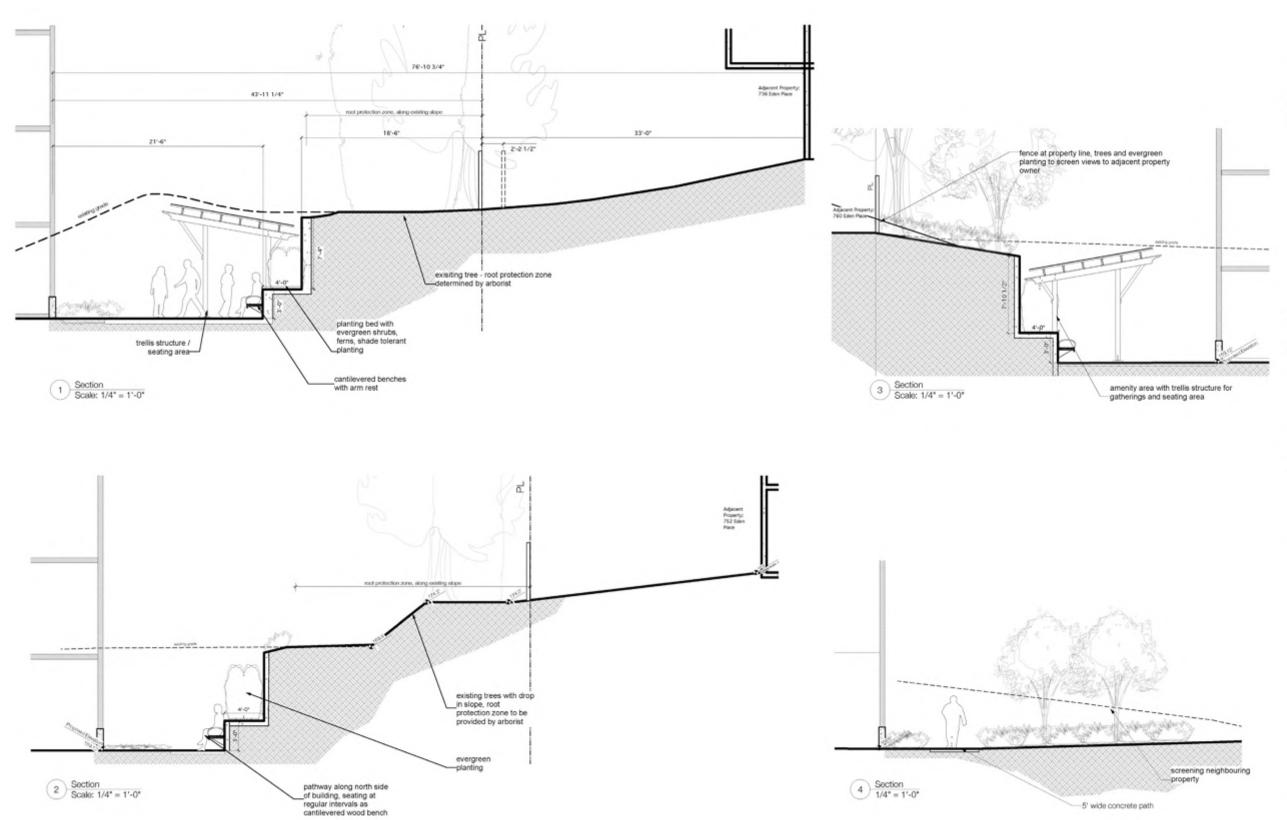
un figna fearrait à partir répairée - anny trais Tra ainge a fois de gastri représent admandes courses de contra fignation constantes

Maison Senior Living

825 Taylor Way & 707 Keith Road West Vancouver, BC

Daning Tele Landscape Details







Normal Data Revolutions

100 Deal Del Anna Marcalet, BE, Sanak VII Sa 1 (002-001 1 (002-001 1) constant 1 (002-001 1) constant 1 (002-001

echipte face at by end-clipsolar concessor. The bary is to a face active spectrum where face parts faceful **spectrum** accessor.

Maison Senior

Living

Project.

825 Taylor Way & T07 Kelth Road West Vancouver, BC

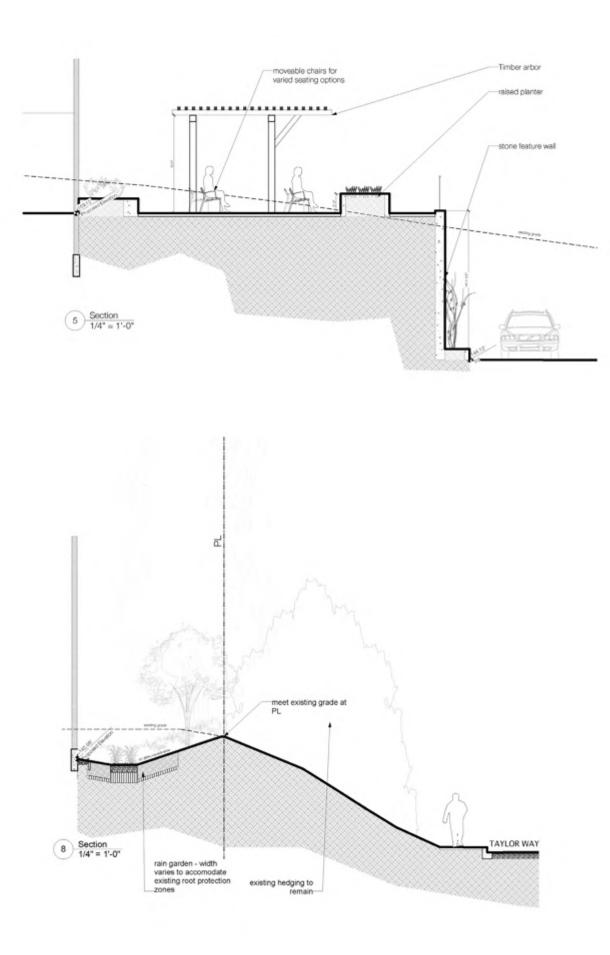
Damp'ree

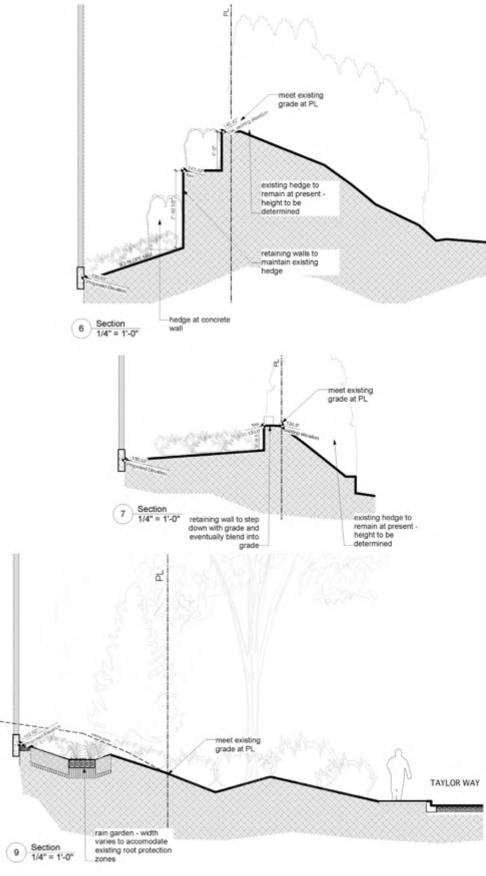
Landscape Sections

Legel



Vorte 21549 Wite Serio Res 90010045-01.08:0014.vez





No. 244 Augusticiae

 Instr
 Data
 Statistics

 4
 01010
 Instriction

 8
 01010
 Instriction

 6
 01010
 Instriction

 7
 01010
 Instriction

 8
 01010
 Instriction

 9
 01010
 Instruction

 9
 01010
 Instruction

 9
 01010
 Instruction

 9
 01010
 Instruction



Pulsanced Seal

Well Peak Did Annual Vol. 514

истории технологи, колонторание на констани. На америа техно на действреталия исторители станото философия – авесания

Print Maison Senior

Living 825 Taylor Way & 707 Keth Road West Vancouver, BC

Daning Tex. Landscape Sections

TAYLOR WAY



1/9/14 Parton 21242 Wile: Sunto-Flox SECTIONS 01.08:2014.wwx

SECTION 5: SUPPORTING STUDIES & REPORTS

As owner and operator of the Maison Seniors Living Residence where health and wellness will be paramount, Milliken Developments has a vested interest in and is committed to reaching a meaningful environmental standards. As a result, and to better clarify the specific sustainability elements anticipated in the building, the following LEED and BuiltGreen Checklists were completed indicating the expected and possible points for the building. The ultimate expectation is that the Maison Seniors Living Residence will reach the Silver level under each rating system.

The general location of the project along with specific treatments to the site including the green roofs and water efficient landscaping provide for a good amount of points in each checklist. Furthermore, a strong sustainable focus is expected to exist with the Energy & Atmosphere and Indoor Air Quality elements of the building were strategic choices of mechanical systems will yield good benefits for each checklist category. Specifically, systems designed around each residential unit provide both good efficiencies and controllability of individual atmospheres, both which are very important as an operator.

Yes ? No LEED Canada-NC 2009 Preliminary Project Checklist 3 2 9 Ma Maison Senior Living Residence, West Vancouver 3 Yes ? No 1 110 Possible Points 40 19 51 Project Totals (pre-certification estimates) 1 1 Certified 40-49 points Silver 50-59 points Gold 60-79 points Platinum 80 points and above 2 Yes 2 No 1 1 12 7 7 S 1 1 1 **Construction Activity Pollution Prevention** Prereq 1 Required 1 Crea 1 Credit 1 Site Selection No 5 Credit 2 Development Density and Community Connectivity 3, 5 1 Credit 3 Brownfield Redevelopment Credit 4.1 Alternative Transportation: Public Transportation Access 3, 6 1 Credit 4.2 Alternative Transportation: Bicycle Storage & Changing Rooms 1 2 Credit 4.3 Alternative Transportation: Low-Emitting & Fuel-Efficient Vehicles 1 Credit 4.4 Alternative Transportation: Parking Capacity 1 1 1 Credit 5.1 Site Development: Protect and Restore habitat 1 1 Credit 5.2 Site Development: Maximize Open Space 1 Credit 6.1 Stormwater Design: Quantity Control 1 Credit 6.2 Stormwater Design: Quality Control 1 1 Credit 7.1 Heat Island Effect: Non-Roof 1 Credit 7.2 Heat Island Effect: Roof 1 Credit 8 Light Pollution Reduction Yes ? No 4 0 6 Water Efficience 1 1 Prereg 1 Water Use Reduction Required 1 2 2 2, 4 Credit 1 Water Efficient Landscaping 1 2 Credit 2 Innovative Wastewater Technologies 2 1 2 2 Credit 3 Water Use Reduction 2 - 4 Yes ? No 4 0 2 1 6 6 23 Energy & Atr Prereq 1 Fundamental Commissioning of Building Energy Systems Required 1 Prereq 2 Minimum Energy Performance Required 1 Prereg 3 Fundamental Refrigerant Management Required 1 6 13 Credit 1 Optimize Energy Performance 1 - 19 1 Credit 2 On-Site Renewable Energy 1 - 7 7 1 Credit 3 Enhanced Commissioning 2 No 2 Credit 4 Enhanced Refrigerant Management 0 3 1 R 2 1 Credit 5 Measurement and Verification Credit 6 Green Power 2 **1** Cr 1





Materi	als & Resources	14 Points
Prereq 1	Storage and Collection of Recyclables	Required
Credit 1.1	Building Reuse: Maintain Existing Walls, Floors, and Roof	1 - 3
Credit 1.2	Building Reuse: Maintain Interior Non-Structural Elements	1
Credit 2	Construction Waste Management	1 - 2
Credit 3	Materials Reuse	1 - 2
Credit 4	Recycled Content	1 - 2
Credit 5	Regional Materials	1 - 2
Credit 6	Rapidly Renewable Materials	1
Credit 7	Certified Wood	1

11 1 3 Indoor Environmental Qua

1

1

Prereq 1	Minimum Indoor Air Quality Performance	Required
Prereq 2	Environmental Tobacco Smoke (ETS) Control	Required
Credit 1	Outdoor Air Delivery Monitoring	1
Credit 2	Increased Ventilation	1
Credit 3.1	Construction IAQ Management Plan: During Construction	1
Credit 3.2	Construction IAQ Management Plan: Before Occupancy	1
Credit 4.1	Low-Emitting Materials: Adhesives and Sealants	1
Credit 4.2	Low-Emitting Materials: Paints and Coatings	1
Credit 4.3	Low-Emitting Materials: Flooring Systems	1
Credit 4.4	Low-Emitting Materials: Composite Wood and Agrifibre Products	1
Credit 5	Indoor Chemical and Pollutant Source Control	1
Credit 6.1	Controllability of System: Lighting	1
Credit 6.2	Controllability of System: Thermal Comfort	1
Credit 7.1	Thermal Comfort: Design	1
Credit 7.2	Thermal Comfort: Verification	1
Credit 8.1	Daylight and Views: Daylight	1
Credit 8.2	Daylight and Views: Views	1

	Innova	tion in Design	6 Points
		Innovation in Design Innovation in Design	1
_	Credit 1.4	Innovation in Design Innovation in Design Innovation in Design	1
		LEED [®] Accredited Professional	1
]	Regior	al Priority	4 Points

redit 1 Durable Building
redit 2.1 Regional Priority Credit
redit 2.2 Regional Priority Credit
redit 2.3 Regional Priority Credit



PRELIMINARY SUSTAINABLE MATRICES

BUILT GREEN® High Density (HD)

Page 1 of 10

Built	Green Items selected must be applied to every unit, except where noted otherwise (i.e.)	
	Section 1: 33 Section 2: 18 Section 3: 22 Section 4: 33 Section 5: 10 Section 6: 13 Section 7: 12 TOTAL POINTS: 141	
Builder No		
House Ac	Idress:	
I. OPE	RATIONAL SYSTEMS	
	on awards points for construction methods and types of products that contribute toward lower energy consumption and/or renewable heating	
	ical systems. 32 (UNDER REVIEW)	
1-1		3
	Duct mastic is a preferred flexible sealant that can move with the expansion, contraction, and vibration of the duct system components. A high quality duct system greatly minimizes energy loss from ductwork. The additions to the system should be sized and designed to deliver	
	the correct airliow to each room. Install individual unit programmable thermostats capable of starting and stopping the system for at least 2	
1-2	different daily schedules per week (2 pts. total for all units).	2
	A set back thermostat regulates the heating/cooling system to provide optimum comfort when the unit is occupied and to conserve energy when it is not. Builders are encouraged to install a central overide system to ensure adequate temperatures for building durability (reference minimum temperatures recommended by CMHC).	
1-3	Install high efficiency heating systems for all units and/or systems serving common areas (min. 90% AFUE gas furnace, min. 85% AFUE oil/gas boiler).	3
	High efficiency condensing fumaces and boilers reduce energy consumption and consequently fossil fuel reliance.	
1-4	Calculate design heat loss and properly size HVAC equipment using CSA F280-M90 or ASHRAE/ACCA Standard 183, and/or implement a boiler management system to match the system operation to building loads and optimize controls for maximum energy savings.	2
	A properly sized heating and cooling system can reduce costs as well as conserve energy. When properly sized, HVAC equipment will run for longer periods which increases the efficiency and durability of the equipment due to less cycling on and off.	
1-5a (new)	central A/C, or min. ENERGY STAR [®] window A/C).	1
1-5	High efficiency A/C units reduce electricity consumption and associated pollution. Centrally locate HVAC systems inside the building's heated envelope and reduce duct length.	
1-5	Roof top units are poorly insulated and waste heat is lost to the environment rather than added to the building. High efficiency heating systems with shorter distribution distances require less energy.	
1-6	Install HVAC systems with variable speed motors (ECM).	
	A variable speed fan motor is designed to vary its speed based on the building's heating and air conditioning requirements. Working in conjunction with the thermostat, it keeps the appropriate air temperature circulating through the building, reducing temperature variances in the home. It also provides greater air circulation and filtration, better temperature distribution, humidity control, higher efficiency and quiet performance.	
1-7	Units contrain multiple heating/cooling zones, thermostatically controlled zones (2 zones = 2pts., 3 zones = 3pts., 4 zones = 4pts.). Efficiency cone be significantly improved by only heating or cooling when occupants are present and by only heating/cooling to the exact desired temperature. Different desired temperatures can be set in each room or space and an individual zone can be turned off when not occupied. This type of system results in a dramatic reduction of energy consumption and operating costs.	
1-8	Install ground/water/solar heat pumps (10) or air-source heat pumps (7), either radiant or forced air, to supply majority of space heating and cooling loads.	
	Heat pumps can significantly reduce primary energy use for building heating and cooling. The renewable component displaces the need for primary tuels, which, when burned, produce greenhouse gases and contribute to global warming. Please Note: Effectiveness of heat pumps is related to climate zone and energy costs. Please consult with specialist or engineer to confirm effectiveness.	
1-9	Provide electricity (1 pt.) and/or natural gas (1 pt.) direct metering for each unit. Direct metering in a Multi Context may require significant additional expenses above and beyond prorated condominium energy fees and holds individuals responsible for energy use.	
1-10	Install and balance an individually controlled active Heat Recovery Ventilator (HRV) and/or solar/geo fresh air pre-heating for each unit (4 pts.) and/or common area (2 pts.) and/or buildings exhaust air (3 pts.)	
	HRVs exhaust return air out of the home while bringing in fresh air for ventilation. The process used to do this takes advantage of the heat in the exhaust air to preheat the incoming air, saving energy.	
1-13	Install a district high efficiency domestic hot water heating system, with min. 85% AFUE boiler, or min. 0.67 EF gas storage water heater (3 pts.). Alternatively install an instantaneous "tankless" domestic hot water system in each unit (3 pts.).	3
	Hot water heater is direct vented with a closed combustion system, i.e. all air for combustion is taken directly from the outside. A direct system utilizes a co-axial vent pipe (pipe inside a pipe), drawing combustion air in through the outer pipe and exhausting the products of combustion through the inner pipe. A power vented heater exhausts air out of the building via a positive exhaust during main burner operation. Both systems eliminate the need for conventional chinneys or flue systems. A tankless water heater does not have a storage tank to keep heated all day, or a plot light; it burns gas only when you need hot water. This eliminates standby heat loss and its higher	

1-13a Install high efficiency pump drive motors for service water distribution with variable speed/flow capabilities

1-14	Hot water storage tanks insulated by manufacturer to a minimum R-15.	2		Incandescent lights l
1-15	An insulation blanket will reduce the standby heat loss of the hot water in the tank. Install solar/air/water/geo (solar fraction >50%) DHW Heating System to supply a minimum of 25% of the	2	1-36	options available. Minimum 25% (1 fluorescent light
	peak DHW heating load and 70% of the total DHW energy load. A substantial amount of energy is wasted heating water in a traditional gas system. Using renewable sources will reduce the consumption of non-renewable energy and also reduce green house gas emissions.		1-37	Fluorescent, compace Minimum 50% of
1-16	Provide roof area (min. 10% area of total) designed for future solar collector (Make solar ready; with solar thermal or PV conduit installed).	1	1-38	Halogen bulbs are slig All EXIT signs are Photo luminescent ex
1-17	A root area with an appropriate slope allows for the effective addition of future solar air, water heating or photovaltaics. Install urban wind/photovaltaic electrical generation system which supplies (10%-2 pts., 20%-4 pts., 50%-8 pts., 100%-10 pts.) of design electrical load for the private area(s) of the building. This does not include electric heat. Urban wind and photovaltaics are renewable energy to generate electricity for the home, greatly reducing reliance on non-renewable	2 to 10	1-39	it. Air tight, insulation no recessed light Prevent heated air fro
1-18	energy sources and also reducing green house gas emission. Install photovoltaic electrical generation system which supplies 50% (1 pt.) or 100% (2 pts.) of electrical needs for the common areas. This does not include electric heat.	1 or 2		
1-19	also reducing green house gas emissions. 50% (2 pts.) or 100% (4 pts.) of electricity used during construction of the project is generated by wind power or equivalent green power certificate.	2 or 4	This section products water used.	DING MATER
1-20	This practice encourages and promotes the use of renewable, sustainable energy resources as well as reducing green house gas emissions. 50% (2 pts.) or 100% (4 pts.) of electricity used by building during first year of occupancy is generated by wind power or equivalent green power certificate (prepaid by builder). This practice encourages and promotes the use of renewable, sustainable energy resources as well as reducing green house gas emissions.	2 or 4	Minimum 2-1	10 (UNDER REVIEW) Insulated Concret Insulating Concrete F shape of a building's left in place to provid
1-21	Install a central drain water heat recovery, with a minimum of 1 DWHR unit installed per 4 apartments (2 pt.) or per 2 apartments (3 pts.). Drain water heat recovery units enable an exchange of heat from greywater to the incoming water. This pre-heating reduces the amount	1 to 3	2-2	Minimum of R-7.5
1-22	of energy required for the hot water tank. Fireplaces in all units are electric, or gas with sealed combustion and electronic ignition.	2		hydronic in-slab heati new changes in them Attached garag
1.00	Sected combustion fireplaces involve a double-walled special vent supplied by the manufacturer that normally vents through a sidewall in a horizontal position. The inner surface removes the flue gases and the outer container provides for passage of combustion air.		2-3	greater than R12 An insulated overhea
1-23 1-24	Install fireplace fan kit to circulate warm air into room on all fireplaces. A fan kit allows the heat generated by a fireplace to be transfered into the hame more effectively. All windows in the project are ENERGY STAR [®] labeled.	2	2-4	Attached garage
	ENERGY STAR labeled windows save energy by insulating better than standard windows, making the home more comfortable all year round, reducing outside noise and can result in less condensation forming on the window in cold weather.	2	2-5	A fully insulated garage Non-solvent base
1-25	All Electric ranges use below 480 kWh/yr based on EnerGuide rating system. EnerGuide label often reduces fuel consumption by approximately 20%.			Water based damp p (VOCs) as the solvent
1-26	Refrigerators (1 pt.), dishwashers (1 pt.), clothes washers (1 pt.) and/or combo washer dryer (2 pts.) are all ENERGY STAR® labeled products. An ENERGY STAR label for refigerator indicates the product has met strict requirements to reduce energy consumption.	4 1 to 4	2-6	Paint Parkade se
1-27	All clothes dryers have an energy performance auto sense dry setting which utilizes a humidity sensor for energy efficiency.	1	2-7	Steel studs made Recycling steel reduc Use Optimum Vo
1-27a	Sensor saves energy by shutting dryer off when clothes are dry rather than leaving it on far a specified time. Install ENERGY STAR [®] labeled bathroom exhaust fans for each unit	1 1		 Exterior and inter- Elimination of h
(new)	An ENERGY STAR label for a bathroom exhaust fan indicates the product has met strict requirements to reduce energy consumption.			- Use of header h - Elimination of c
1-28	Other building appliances supplied at the time of sale (i.e., TV, LCDs, security systems) are energy efficient/ENERGY STAR® rated. An ENERGY STAR label indicates the product has met strict requirements to reduce energy consumption.	1		- Elimination of c framing (1 pt.)
1-29	An access shak ace inductes the product has the suici requestments to reduce energy consumption: Exposed Exterior Accessibility Ramps heated with renewable energy or waste heat.	2		- Use of two stud nt 1 For more details on O
1-30	Install properly supported ceiling fan wired rough-in for each unit.	1	2-9	Walls and roof de A 24" module takes in
1-31	Install interior motion sensor light switches in over 25% (1 pt.), 50% (2 pts.) or 75% (3 pts.) of hallways/corridors and stairwells.	3 1 to 3	2-10	Use of insulated insulation value Headers can either be
1-32	Motion sensor switches prevent lights from staying on in rooms that are unoccupied. This helps reduce electricity consumption. Install lighting with an automation control system capable of unified automation control of lighting loads for all common areas. Lighting and automation control systems prevent lights from staying on in rooms without occupants, thereby reducing electricity	2 2	2-11	Install manufact filler of a minimu Rim and band joists c
1-33	Lighting and automation control systems prevent lights from suging on in forms without occupants, interesty reducing electricity consumption. Install automatic lighting system (2 pts.) and/or ventilation system (2 pts.), which are triggered by movement or CO levels, for garages/ parkade.	4 2 to 4	2-12	Structural insulation Reduces thermal might framed wall. All insulation use
1-34	Automating will allow better control and energy efficiency. Exterior Lighting follows IESNA illuminance requirements for recommended practice manual: Lighting for	2 2	2-13	or 50% (2 pts.). Recycled content m Association, insulation
1-04	Exterior Environments. This addresses light pollution issues. The Illuminating Engineering Society of North America can be found online at: iesna.org and the "Jubiling for Exterior Environments" quide (IESNA RP-33-99) can be purchased there.	~	2-14	Association, insulation Insulation levels r
1-35	Common Area lit with high efficiency (non-incandescent) lamps.	1 1		Model New Energy C
		- ago _ of 10	2-15	Replace exterior



(new)

BUILT GREEN CHECKLIST

Incandescent lights lose much of their energy as heat rather than light and therefore are not as energy efficient as many of the other

	options available.	
36	Minimum 25% (1 pt.), 50% (2 pts.) or 100% (4 pts.) of light fixtures are L.E.D., fluorescent or have compact fluorescent light bulbs installed in each unit.	1, 2 or 4
37	Fluorescent, compact fluorescent and L.E.D bulbs use 50% less energy than standard bulbs and last up to ten times longer. Minimum 50% of recessed lights in the entire building use halogen bulbs.	1
	Halogen bulbs are slightly more energy efficient, last longer and provide a more effective task light than conventional bulbs.	_
38	All EXIT signs are photo luminescent or LED. 2 Photo luminescent exit signs use no power as the light is supplied by a phosphorous chemical that absorbs light until needed and then emits	2
39	it. Air tight, insulation contact-rated recessed lights are used in all insulated ceilings, or insulated ceilings have	1
	no recessed lights. Prevent heated air from exhausting through ceiling. Air tight light fixtures lead to a more airtight, energy efficient home.	-
	TOTAL SECTION POINTS (min. 32 required): 33	
	DING MATERIALS	
	in deals with building components that make up the structure of the home. Items involve alternatives to using large dimensional lumber,	
	with a recycled component, utilizing wood products that come from sustainable managed forests and reducing the overall amount of lumber	
	10 (UNDER REVIEW)	-
1	Insulated Concrete Forming system (ICF's) used below grade (2 pts.) and/or above grade (2 pts.). Insulating Concrete Forms (ICF) are hollow building elements made of plastic foam that are assembled, often like building blocks, into the shape of a building's exterior walk. The ICFs are filled with reinforced concrete to create structural walls. Unlike traditional forms, the ICFs are left in place to provide insulation and a surface for finishes.	2 to 4
2	Minimum of R-7.5 insulation installed under entire basement/foundation slab under conditioned space.	2
	Insulation installed under the basement stab will reduce the downward heat transfer into the ground below the stab, especially when hydronic in-stab heating is installed. Insulation under the stab can reduce temperature swings in the heated space and respond quicker to new changes in thermastal settings.	-
3	Attached garage, parking and/or loading dock overhead doors are insulated with R8 to R12 (1 pt.) or greater than R12 (2 pts.). An insulated overhead garage door will reduce heat loss.	1 or 2
4	Attached garage/parking walls and ceiling are insulated to NBC minimum (R12 for walls, R34 for ceilings).	1
	A fully insulated garage acts as a buffer zone, reducing heat loss.	
5	Non-solvent based damp proofing (seasonal application).	1
	Water based damp proofing products use water as a thinner. Oil based damp proofing give off a number of volatile organic compounds (VOCs) as the solvent evaporates after application. These VOCs can be a strong irritant and can add to air pollution.	
6	Paint Parkade semi gloss white to reduce number of required lighting fixtures. Using high reflectance white paint allows for fewer lights to be used in the parkade area.	1
7	Steel studs made from a recycled steel (min. 75%) are used to replace wood studs (min.15%).	1
8	Recycling steel reduces landfill waste and saves an wood consumption. Use Optimum Value Engineering (OVE) to reduce wood use in traming: - Exterior and interior wall stud spacing at 24" on-center (2 points) or 19.2" on-center (1 pt.). - Elimination of headers at non-bearing interior and exterior walls. (1 pt.) - Use of header hangers instead of jack studs. (1 pt.) - Elimination of cripples on hung windows. (1 pt.) - Elimination of double plates, use single plates with connectors by lining up roof framing with wall & floor framing (1 pt.) - Use of two stud corner framing with drywall clips or scrap lumber for drywall backing instead of studs. (1	1 to 7
	nt 1 For more details on Optimum Value Engineering (OVE) framing principles see www.buildingscience .com.	_
9	Walls and roof designed as 24" module to reduce waste. 2 A 24" module takes into account the size of sheets of OSB or plywood, stud spacing, carpet size etc. 2	2
10	Use of insulated headers (either manufactured or site built open insulated single headers) with minimum insulation value of R10.	1
11	Headers can either be insulated on site or can be a pre-manufactured product (often insulated with a foamed plastic). Install manufactured insulated rim/band joist or build on site by setting back joists to allow rigid insulation filler of a minimum R10.	2
12	Rim and band joists can either be insulated on site or can be pre-manufactured (often insulated with a foamed plastic).	2 to 5
ı Z	Structural insulated panel system (SIPS) used for walls (3 pts.) and/or for roofs (2 pts.). Reduces thermal migration and controls air leakage – Keeps heating and cooling costs to a minimum compared to a conventionally framed wall.	210.5
13	All insulation used in the project is third-party certified to contain a minimum recycled content: 40% (1 pt.) or 50% (2 pts.). Recycled content means less landfill waste and raw material use. Also, according the North American Insulation Manufacturer's	1 or 2
	Association, insulation with recycled content takes less energy to produce than using all raw materials.	7
14	Insulation levels meet or exceed the MNECB (may include Roof-R28, Walls R14, Floor R14).	1
	Model New Energy Code minimums will help to keep heating and cooling costs to a minimum compared to a conventionally framed wall.	- -
15	Replace exterior wood sheathing with installed insulating sheathing.	f 10 2



PRELIMINARY SUSTAINABLE MATRICES

	Using rigid insulation instead of wood for exterior sheathing conserves farest resources, reduces thermal migration and controls air leakage;		
2-16	It also keeps heating and cooling costs to a minimum compared to a conventional vall. Deck (1pt.), balcony surfaces (1pt.), and/or veranda structure (1 pt.) made from a third-party certified sustainable harvested wood source or third-party certified sustainable concrete. The issue of sustainable forest management (SFM) is considered to be of such importance by the Canadian forest industry that, in 1993, a		1 to 3
	group of 22 argonizations representing virtually all of the industry came together to form the Canadian Sustainable Forestry Certification Coalition. The coalition regroups several different certification standards that each have their strengths and weaknesses. For more information, see www.sfms. com. Concrete produced from aggregates derived from a pit or quarry with a valid reclamation plan approved by Meterials and Resources Canada or the governing provincial body.		
2-17	Dimensional lumber from a third-party certified sustainable harvested source used for floor framing (1 pt.), wall framing (2 pts.), and/or roof framing (1 pt.). Saves old growth forests by using trees from a second generation forest.		1 to 4
2-18	Environmentally engineered flooring system (i.e., Uses reclaimed/recycled/rapidly renewable wood waste, fly ash concrete (1pt-30%), recycled steel (1pt-90%)). Use of Engineered floor system saves old growth forest by using components from second generation forests and the use of recycled materials.		1
2-19	Environmentally engineered products for all load bearing beams (i.e., Uses reclaimed/recycled/rapidly renewable wood waste, fly ash concrete (30%), recycled steel (90%)). Engineered products include wood products, concrete and recycled steel.		2
2-20	Environmentally engineered products for all exterior window and door headers (i.e Uses reclaimed/recycled/rapidly renewable wood waste, fly ash concrete (30%), recycled steel (90%)).		1
2-21	Engineered products include wood products, concrete and recycled steel. Engineered stud material for 10% of stud wall framing.	1	1 1
2-21	Use of Engineered lumber products saves old growth forest by using components from second generation forests and recycled materials.		1 '
2-22	Engineered and/or finger-jointed plate material. Use of recycled materials saves oid growth forest.	1	1
2-23	Finger-jointed studs for 90% of non-structural stud wall framing.		2
2-25	Use of recycled materials saves old growth forest. Recycled content exterior wall sheathing (min. 50% pre or post consumer). Recycled content reduces londill waste and the use of new materials.		2
2-27	100% Recycled content rainscreen attachment system. Use of recycled content polypropylene, steel or aluminum rainscreen strapping may replace the traditional use of treated wood strapping on rainscreen systems.		2
2-28	Advanced sealing package, non-HCFC expanding foam around window, door openings and all exterior wall penetrations (2 pts.). All sill plates sealed with foam gaskets or a continuous bead of acoustical sealant (1 pt.).		1 to 3
2-29	Controls air leakage and keeps heating and cooling costs to a minimum. Builder has installed a green roof over 50% (3 pts.), 75% (5 pts.) or 100% of total roof area (7 pts.), Green roots are defined as a system of plants, growing medium and root/waterproof membrane that acts as a whole to maximize the available environmental benefits of improving air temperature (reduced heat island effect), air pollution, storm water management and green space. Extensive or 2-6° Thickness typically requires 30-40 lbs/th ² structural support, while Intensive roots (8°-4) require significant structural support.		3, 5 or 7
2-30	anotan subcort. Builder has incorporated exterior horizontal and/or vertical shading devices for glazing (2 pts.), or exterior operational shading devices (4 pts.).	2	2 or 4
	Shading windows from solar heat gain is a key design strategy for passive cooling and to reduce cooling loads on active HVAC systems in multi buildings. Light shelves and/or louvers can be optimized to allow for winter solar gain, while reducing overheating during the summer.		
2-31	All decks or balconies are thermally broken from the envelope by R10 (1 pt.), or fully separated (3 pts.).		1 or 3
	TOTAL SECTION POINTS (min. 10 required):	18	
			-
This section products w	TERIOR and INTERIOR FINISHES on focuses on the finish materials used both inside and outside of the project. The items listed include using longer lasting products, with recycled content and products that are harvested from third party certified managed forests.		
	10 (UNDER REVIEW)		1
3-1	Exterior doors with a minimum of 15% recycled, recovered, or third party sustainably harvested content.	1	1
3-2	Recycled or recovered content ensures we keep our landfill use to a minimum. All exterior doors manufactured from fiberglass.		1
	Fiberglass doors insulate better than steel skinned or wood doors, have a longer lifespan, do not warp, twist or crack, and therefore reduce landfill use.		-
3-3	Exterior window frames contain a minimum of 10% recycled, recovered, or third party sustainably harvested content.	1	1

	Reusing materials such as plastics reduces landfill usage, which may not be biodegradable.		
3-4	Exterior window frames are made from third-party certified sustainable harvested wood.		2
	Uses trees from a forest managed system that prevents clear cutting trees, and replants trees to replace from which they've been harvested	n	
3-5	Concrete used in home has a minimum supplementary cementing material of 25% (1 pt.) and/or 40% (2 pts.) and is within the scope of proper engineering practices.	2	1 to 2
		Page 4 of 1	0

	For every one forme of Parliand cement generated, eighth tenths of a ton of carbon dioxide is produced. Supplementary cementifious	
3-6	products include By each blast fundace slag as well as metakaolin. Natural cementificaus stone/stucco/brick or fiber cement siding – complete or combination thereof for 100%	
3-7	Battens are included in cladding. Strong, long lasting, fireproof material. Exterior trim and finish is made of recycled content (50% min.) material, durable and fire rated; trim (1 pt.) and/or wall finish (4 pts.). Fiber cement fascia and soft, made with recycled content from sawmill waste and Partiand cement, is a strong, long lasting and fireproof	
3-8	material. Exterior trim (3 pts.) and /or siding materials (4 pts.) have recycled and/or recovered-content (min. 50%). 3 to 4	
	Recycled and/or recovered-content trim materials reduce the amount of new material used in production by gluing up miss scraps into large pieces, which conserves natural resources and reduces landfill usage.	
3-9	Exterior trim materials are manufactured from OSB . 1 Trim materials manufactured from OSB uses a laminating process to make larger pieces from smaller pieces or strands of wood. The process saves aid growth forests by using trees from forest managed systems that prevents clear cutting trees, and replants trees in areas from which they have been harvested.	
3-10	All exterior trim is clad with pre-finished metal (1 pt. over top wood backings, 2 pts. without wood backings). 2 1 to 2	
	Trim clad with pre-finished metal is a durable long lasting product that requires no maintenance, reduces waste in landfills due to long life of product.	
3-11	Deck or balcony surfaces made from recycled materials: 50% (1 pt.), 75% (2 pts.), 100% (3 pts.), and/or from low maintenance materials (2 pts.) (Deck surfaces should not need maintenance of any kind, including painting, for a minimum of 5 years). Substituting recycled material outdoors avoids the use of pressure treated and high mildew resistant wood that may atherwise be	
	harvested from disappearing old growth or rain forests. Material which lasts longer and reduces landfill usage tends to require little to no maintenance, saving replacement costs and reducing energy spent. Install 25-year (2 pts.), 30-year (3 pts.), 35-year (4 pts.), 40-year (5 pts.), or 50-year (6 pts.) roofing material	
3-12	with manufacturer's warranty. A longer warrantied root system soves money in replacement costs, and reduces the use of landfills due to the longevity of the product.	
3-13		
	Recycled content roof material reduces the use of new resources, and waste in landfills.	
3-13a	slopes > 2:12).	
(new)) Roofs with a high solar reflectance help cool the building during the summer by reducing the heat island effect. Interior doors made with recycled or recovered content (min.15%-1 pt.), or from third-party certified	
3-14	sustainably harvested sources (2 pts.). Recycled content ensures we keep our landfill use to a minimum.	
3-16	Domestic wood from reused/recovered or re-milled sources – 500 square foot minimum for flooring or all 6 cabinets or all millwork. Reused, recovered or re-milled sources eliminate the need for new resources, saves energy, transportation costs, and forestry from depletion.	
3-17		
3-18		
3-19	Recycled-content carpet is a good use of renewable resources, lessens off gases, and improves ar quality. 100% recycled or recovered content underlayment or use of concrete finishes to enable the flooring to remain concrete.	
3-20	Concrete finishes such as stamped or stained concrete etc. Install a minimum of 300 square feet per unit of laminate flooring.	
3-20	Laminate flooring is made up of sustainable raw materials.	
3-21	must be third-party certified to be from managed forests or from certified sustainable sources.	
3-22	flexible. All ceramic tile installed in the project has a minimum of 25% recycled-content. 2 2 Reduces landfill usage.	
3-23		
3-24		
3-25	Solid bardwood trim from third party certified sustainable baryested sources approved for millwork (2 pts)	
3-26	areas from which they have been harvested. Paints or finishes with minimum of 20% recycled content. Paints or finishes made form recycled content are environmentally friendly because recycling paint reduces the hazardous waste in	
3-27	Inndifils. Natural granite, concrete, recycled glass or stone countertops in 100% of the kitchens (2 pts.) and all other countertop areas (1 pt.). Natural product is more durable; easy to clean and maintain and is resistant to heat and scoring.	
3-28		



BUILT GREEN CHECKLIST

3-29 PVD finish on all of Physical Vapor Dispos

IV. INDOOR AIR QUAI This section focuses on the qualit from all natural materials as well a Minimum 15 (UNDER REVIEW) 4-1 Install pleated m a HEPA filtration

Heared an interstore
 Heared an interstore
 Herough the pleated
 aitome particles from
 level of filtration by u
 works by placing an can be washed in yu
 removal available - 5
 anter be parameted

4-2 Install power dru

 Proper humidity provi savings. Controlling hi direct the heated a distribution throughout.
 4.4 Install in-line ven A programmable time Recovery Ventild A Heat Recovery Ventild A Heat Recovery Ventild A Heat Recovery Ventild and have its own inter air to exhaust from th work. Much like the recovery efficiency. It and air conditioned 1 this feature diplays 1 equipment running efficiency.
 4.6 Install thermostra this leature diplays 1 equipment running efficiency.

4-6 b Install timer switch recreation, storat (new)
4-6 c For indoor pool qualified contract (new)
Dehumidification system of a computed contract (new)
Dehumidification system of a computed contract (new)
Dehumidification system of a computed system of a computer solit (new)
Comput

(new)

 (new)
 Entryway systems the of backdraft.

 4-7
 All combustion of backdraft.

 sepecially helpful
 Install hardwirze, are used in the Carbon monoxide of Carbo

 4-9 Seal all permar complete (1 pt.). This process helps eli housing unit.
 4-9 a Flush out each u by opening all est

eat board are made from agricultural waste. door hardware (1 pt.) PVD finish on all faucets (1 pt.). sition (PVD) provides a more durable product; no toxic wastes are produced making it. TOTAL SECTION POINTS (min. 10 required):	22	1 to 2
LITY ity of the air within the finished project. Products listed here include materials that are low in VOC's, products made as various air cleaning and ventilation systems.		
nedia filter (1 pt.) or an electrostatic air cleaner (2 pts.) or an electronic air cleaner (3 pts.) or system (6 pts.) or an ultraviolet air purifier (2 pts.) in conjunction with the HVAC system. In the winn maleman man may been preview on loade to provide more standar dress. Insee predice air mines are orient all the media of rifler types and are a whole house and ittler. By lincreasing the surface area for callecting dust, airliow d air filter is less restricted. The electrostatic air cleaner is a permanent washable oir filter that traps and removes m the air before being circulated through the funce and into the home. An Electronic Air Cleaner offers a superior using advanced, 3-tage littration technology to trap and filter airborne particles like dust, cat dander and smoke. It electric charge on airborne particles, and then collecting the charged pollutants like or angent. The air cleaner cells our distwasher or sink. HEPA stands for High-Efficiency Particle Aresting, HEPA filtration offers the high-particulate sys7% of particles that pass through the system including dust, cat dander, certain bacteria, pollens and more. The		1,2, 3 or 6
to the cold air return of the forced air heating localing surfam which provider a whole house filtration surfam		
Im humidifier (1pt.) or a drip type humidifier (2 pts.) in conjunction with the HVAC system, ides a more confortable living environment at a lower temperature, so you can turn down your themostal for energy umidity also means molectriang dry air to prevent damage to hardwood floos and woodwork. Power drum humidifiers air through a water-laden evaporator sleeve which absorbs moisture and then returns to the heating system for ut the home.		2
ntilation fan with programmable timer (separate switch from lighting) in each unit.		1
rer ensures necessary, regular, automatic mechanical ventilation of the housing units. Heat Recovery Ventilator (HRV-2 pts.) or an active Heat Recovery Ventilator/ Energy ator (HRV or ERV-4pts.) in each unit.		2 to 4
entilator (HRV) is an air exchanger that exhausts humid, stale, polluted air out of the housing unit and draws in fresh, nvisible pollutants produced by common household substances, plus dust and excess humidity that get trapped in increase yourrisk of chronic respiratory illness and your home's risk of serious structural dranage. A passive HRV unit does smal tan and is 100% fumace assisted. It works by lying the exhaust side of the unit to the supply air plenum which forces the housing unit and at the same time firsh air enters from outside through the unit and into the cold air return duct. HRV the ERV recovers heat, it also recuperates the energy trapped in moisture; this greatly improves the overall In dry, climates and humidified homes the ERV limits the amount of moisture expelled from the home. In humid climates homes, when it is more humid outside han inside, the ERV limits the amount of moisture expelled from the housing unit.		
at that indicates the need for the air filter to be changed or cleaned. Ther maintenance reminders on the themostat, Regular furnace maintenance is required to keep your mechanical		1
efficiently and problem free as well as ensuring a healthy indoor air environment.		
n exhaust fan controls in each unit using either an occupancy sensor, automatic humidistat matic timer, or continuously operating exhaust fan.		1
an controls increase occupant comfort by further controlling indoor moisture and odour levels.		
ches or occupancy sensors on all local exhaust fans outside of individual units (i.e. laundry, age areas, etc.).		1
exhaust fans only when necessary using controls helps reduce heat loss of interior air to outside, and also reduces on by reducing duration of fan operation.		
areas, install a designated dehumidification system designed by a consulting engineer or actor to match the water and air temperatures maintained in the area.		1
tems serving pool areas eliminate the need to exhaust large quantities of indoor air, therefore reducing heat loss.		
ent entryways leading from outdoors, install an entryway system of at least 10 feet in length t and particulates (i.e. grates/grills/slotted systems, or roll-out mats that are maintained vice organization).		2
at capture dirt and particulates from outdoors help reduce occupants exposure to indoor airborne contaminants		
space and water heating equipment located within building are sealed with no possibility appliances draw all their combustion air from the outdoors, which eliminates any chance of back drafting. This feature	3	3
n well sealed buildings. These types of appliances do not negatively affect indoor air quality. d carbon monoxide detector within each unit, if combustion spillage susceptible appliances building.		1
electors wan against high levels of toxic carbon monoxide. nent ductwork upon installation, removing seals once all phases of construction are), and/or power vacuum all HVAC ducting prior to occupancy (1 pt.). liminate poliutants that drop into the HVAC ducting during the construction process from being circulated into the	1	2
unit with fresh air for at least 48 hours after all construction phases and prior to occupancy exterior windows and interior doors and running ventilation system.	2	2
- · ·	Page 6 of	10



PRELIMINARY SUSTAINABLE MATRICES

(new)	Flushing out units with fresh air after construction helps reduce occupants' exposure to indoor airborne contaminants from dust, VOCs and other particulates that have accumulated during construction		
4-11	All insulation in the project is third-party certified as low or zero formaldehyde. Formaldehyde may cause eye, nase, and throat initiation, headaches, loss of coordination, nausea, damage to liver, kidney, and central nervous system	2	2
4-12	Third-party certified low formaldehyde sub floor sheathing.		3
	Formaldehyde is colorless gaseous organic compound, water soluble, with a characteristic pungent and stiffing smell. Building materials low in or free of formaldehyde glues are used in the floar underlayment, cabinetry and elsewhere to protect the indoor air quality.		
4-13	Third-party certified low formaldehyde underlayment is used in the project. (ANSI A208.1 – 2009 concentration s0.21 ppm). Low formaldehyde [theod hand formaldehyde-free bindes (PMDI) are available and becoming more common. FSC certified OSB is		1
	becoming more common, reducing environmental impacts on air, water, social quality.		
4-14	Low formaldehyde particle board/MDF used for cabinets (ANSI A208.2 – 2009 concentration ≤ 0.21 ppm).	1	1
	Urea formaldehyde-free fibreboard can be used in the same way as conventional fibreboard, but with the added caution of greater potential for water damage.		
4-15	Low formaldehyde particle board/MDF used for shelving (ANSI A208.2 – 2009 concentration \leq 0.21 ppm).	1	1
4-16	Zero formaldehyde particle board/MDF used for cabinets (2 pts.) and/or for shelving (2 pts.). Cabinets made from formaldehyde free particleboard or MDF eliminate the Volatile Organic Compounds (VOC) that off gas into the home, resulting in healthier index or in quality.	4	2 to 4
4-17	All linterior wire shelving is factory powder coated. Viryl coating on conventional shelving units off gas VOC taxins.	2	2
4-18	Water-based urethane finishes used on all site-finished wood floors.		2
	Water-Based Epoxy: Generally referred to as "epoxy-modified finish," water-based epoxy finish differs from its solvent-based counterpart in that the epoxy resin is itself the catalyst for an acrylic or urethane resin.		
4-19	All wood or laminate flooring in the project is factory finished. Installing a pre-finished floor eliminates the time, the dust and the odors associated with the on-site sanding and finishing of an unfinished aroduct.	2	2
4-20	Vater-based Lacquer or paints are used on all site built and installed millwork, including doors, casing and baseboards. Water based thefor finish products reduces VOC off-gasing which improves indoor air quality.	3	3
4-21	Interior paints are used that have low VOC content (2 ptsStandards are < 150 grams/liter of VOCs) and/or interior paint is used that has no VOC's in base paint-prior to tint (3 pts.). Volatile Organic Compounds (VOC) are a class of chemical compounds that con cause shot or long-term health problems. A high level of VOCs in paints/linkines off gas and can have detimental effects to a building's indoor air quality and occupant health, propain with VOC's in the range of 5 grams/liter or less can be celled "zero VOC", according to an EPA standard. Some manufactures may claim "zero- VOC's, but these paints may still use colorants, blocides and fungicides with some VOC's. Adding a color tint usually brings the VOC level to b 10 grams/liter, which is all auto low.	2	2 to 5
4-22	Carpet and Rug Institute (CRI) IAQ label on all carpet used in units (2 pts.) and/or on all underlay used in units (1 pt.).	3	1 to 3
	To identify carpet products that are truly low-VOC. CR has established a labeling program. The green and while logo displayed on carpet samples. of the CR indoor Ar (2001) Carpet Testing Program, in howncown siteframs the consumer that the product hype has been tested by an independent laboratory and has met the citeria for very low emissions. The adhesives used to install carpets and the latex rubber by some monufacturiers to adhere face fibers to backing materials generate validite organic compounds (VOCC). Carpets also cover large surfaces within an interior environment and can provide "sink" for the aborption of VOCS from others sources.		
4-23	Natural wool carpet in all living areas. Natural wool carpets are durable and use less secondary backing materials and chemicals. Off gassing is typically caused by the secondary backings and chemical additives in synthetic carpets, for controlling mildew, lungus, fire and rot.		2
4-24	All vinyl sheet flooring is installed with low VOC adhesives (1 ptLow VOC = standard is < 60 grams per litre), and/or is replaced by hard surface flooring (2pts.), and/or is replaced by natural linoleum (1 pt.).	2	1 to 4
4-26	Low VOC adhesive or backing minimizes the amount of VOC off-gassing, therefore improving IAQ. All ceramic tiles are installed with low VOC adhesives and plasticizer-free grout. (Low VOC = standard is less than 65 grams per litre).		1
	Nost adhesives are still based on 58 lates, which releases large quantilies of volatile organic compounds (VOCs), the valatile solvents are used to emultily (or liquely) the resin that acts as the bonding agent. However, water-based adhesives emit far less VOCs than their conventional solvent based counterparts. There are three types of low-VOC formulas: water-based (latex and acrylics); reactive (silicone and polyurethane); and exempt solvent-based (VOC-compliant solvents). While all three technologies yield low- or zero-VOC coulds, sections, and adhesives. their performance is signify different.		
4-28	All carpet in units are replaced by hard surface flooring. Hard surface flooring is generally more durable and improves the IAQ within a building. Carpets collect dust, dust miles and other allergers which when disturbed become albome particulates, directly affecting the health of the accupants.	4	4
	TOTAL SECTION POINTS (min. 15 required):	33	
	L		
V. WAS	TE MANAGEMENT		
	n deals with the handling of waste materials on the construction site and encourages recycling.		
winimum	7 (UNDER REVIEW)		

5-1	Comprehensive recycling program for building site including education, site signage and bins.		2
	A comprehensive recycling program that is strictly followed significantly reduces the amount of waste ending up in landfills. Currently it is estimated that up to 50% of landfill waste is construction related.	Page 7 of	f 10

5-2	Collection of waste materials from site by a waste management company that is a current member of a provincial recycling council or equivalent association and verifies that a minimum of 10% of the materials collected from the construction site have been recycled. Not only does this reduce overall waste of product, it ensures that as much product as possible is being utilized for the production of future resources.	4	4
5-3	National cases Suppliers and Trades recycle their own waste. (1 pt. per trade, max. 4 pts.). Trades being responsible for recycling and removal of waste not only reduces landfill waste, but also promotes a cleaner and safer working environment		1 to 4
5-4	Minimum 25% (2 pts.) or 50% (4 pts.) by weight of waste materials collected from construction site is diverted from waste stream. Trades being responsible for recycling and removal of waste not only reduces landfill waste, but also promotes a cleaner and safer working environment.	2	2 or 4
5-5	Use of recycled materials derived from local construction sites (1 pt. for each different product used, max of 3 pts.). Products recycled from the construction site, such as mulched wood cut offs or mulched gypsum are often useable as either day/ sail	I	1 to 3
5-6	water retention additives or for organic burning. Trees and natural features on site protected during construction.		1
	The protection of existing trees and other natural features such as streams, ponds and other vegetation reduces environmental impact, and ecosystem impact. Many of these features can be protected simply by following good waste management procedures.		
5-7	Shared transportation benefits: provide one parking stall for a car-sharing vehicle (1 pt.), and/or a car sharing vehicle as one component of condominium association (3 pts.) and/or bicycle storage on site (1 pt.), and/or bicycle storage on site (1 pt.).	1	1 to 5
	Providing a vehicle to share allows occupants to live without their own vehicle and using the shared vehicle when needed. Provision of covered storage facilities for securing bicycles on site encourages the use of alternative transportation.		
5-8	Metal or engineered durable form systems used for concrete foundation walls.		1
	The use of metal forming systems reduces the requirement of lumber, a limited resource.		
5-9	Reusable bracing is used for framing.		1
	The use of reusable bracing for framing reduces the requirement of lumber, a limited resource.		
5-10	Install built-in recycling center with two or more bins in each unit (2 pts.) and/or provide composter to each unit (1 additional pt.).		2 to 3
	By installing built in recycling centers, which can be as simple as labeled containers (paper, cardboard, cans, plastics, etc.), Occupants are more likely to utilize the pre-existing localities and thus, contribute to the reduction in variats heading to the landill by gving accupants an option for arganic waste such as to food lettovers.		
5-11	Provide a central recycling center for the housing project (1 ptmin. of paper, glass and tin recycling) and/or install trash compactor for unit or building (1 pt.).	2	1 to 2
	Providing a recycling center will promote recycling among the accupants. Installing a trash compactor, while not actually reducing the mass of waste, does help by reducing it's volume, which over time can make a significant difference to landfill levels.		
	TOTAL SECTION POINTS (min. 7 required):	10	
	TER CONSERVATION		
	n encourages a reduction in the amount of water used in the home or in individual units within multi story buildings. 7 (UNDER REVIEW)		
6-1	CSA approved single flush toilet averaging 1.6 GPF or less installed in all bathrooms.		2

6-1	CSA approved single flush toilet averaging 1.6 GPF or less installed in all bathrooms.		2
	Lower flow toilets can save a substantial amount of water over time.		
6-2	Install a dual flush or 1.2 GPF toilet in one or more bathrooms in each unit (2 pts. for one bathroom, 3 pts. for	3	2 or 3
02		•	
6-3	These toilets offer a choice between two water levels for every flush; 1.6 GPF (6 LPF) or 0.8 GPF (3 LPF).		
6-3	Install waterless urinals in men's public facilities. The Average public urinal uses approximately 400 litres of water/day or 3.8-10 litres per flush. Waterless urinals are more sanitary, reduce		
	montheappe, installation costs approximating modified or more year of the profiles. In the rest and the offer samely, reduced montheapper share the rest and the offer samely, reduced montheapper share the rest and the offer samely reduced montheapper share the rest and the offer samely reduced montheapper share the rest and the offer samely reduced montheapper share the rest and the offer samely reduced montheapper share the rest and the offer samely reduced montheapper share the rest and the r		
	Insulate the first three feet of the water lines on the hot water tank with flexible pipe insulation where units		
6-4	contain independent DHW system (1 pt.) and/or insulate all hot water lines to all locations (2 pts.).	1	1
	Minimizing the heat loss in the water line will decrease the initial water wasted by delivering hot water faster. Minimizing the heat loss in the		
	water line will decrease the initial water wasted by delivering hot water faster.		
6-5	Install hot water recirculation line.	3	3
	Having the hot water re-circulated from the hot water source to the fixture points will decrease the initial water wasted by delivery the hot water faster.		
6-6	Install low flow faucet aerators on all bathroom and kitchen sinks (1 pt.) and/or install hands free lavatory or	1	1 to 5
0-0	kitchen faucets in each unit (4 pts.).		110.5
	Low flow faucets may be included if flow rate is a maximum of 3.8 L/ minute on bathroom sinks and/or 6.8 L/minute on kitchen sinks. Battery powered electronic sensor minimizes the spread of germs and saves water.		
6-7	Supply front loading clothes washer in each unit.	3	3
	Front loading clothes washers conserve water by design, as they are only required to fill up the washing compartment 1/3 full to effectively		
	wash clothing. Additionally they use up to 75% less environmentally damaging laundry detergent, AND they also conserve electrical or gas energy by significantly reducing drying time for clothes with a more thorough spin cycle.		
6-8	Install water saving dishwasher that uses less than 26.0 L/water per load in each unit.	1	1
	Water saving dishwasher uses technology to reduce both the amount of water required as well as electrical energy requirements. The		
	EnerGuide appliance directory put out by Natural Resources Canada has a comprehensive listing of all manufacturers and models of dishwashers and other appliances with water usage and energy efficiency ratings.	Page 8 of	10
	asmodshels and onner oppirations with water usage and energy enriciency failings.	raye a or	10

6-9	Install permeable paving materials for driveways and walkways (min. 70% of hardscape area). Permeable paving materials allow rainwater to flow back into the ground instead of into storm sewers.	1
6-9 a	Design all impermeable hardscape surfaces to direct rainwater to an on-site infiltration feature (i.e. vegetated swale, rain-garden, cister, etc.)	1
(new)	Designing for on-site infiltration allows rainwater to flow back into the ground instead of into storm sewers.	-
6-10	Install a water meter in every unit.	3
	Installing a water meter in each unit makes the occupants more aware or and responsible for water use.	
6-11	Install Efficient Irrigation Technology that has head-to-head coverage (1 pt.), a central shut-off valve (1 pt.), a sub meter (1 pt.), uses drip irrigation for at least 50% of planting bed area (1 pt.), has a pressure regulating device to reduce (1 pt.), high efficiency nozzles with a distribution uniformity of \ge 0.7 (1pt.), and/or motion sensor/rain delay controller (1 pt.). Max. 3 points can be claimed.	1 to 3
	Water efficient irrigation systems that include sensors, regulators, micro drip feed systems etc. help reduce the demand on the municipal	
6-12	water system. Provide a list of drought tolerant plants and a copy of the local municipality water usage guide to building owner with closing package.	1
	Most municipalities provide a guide that gives the water requirements of various plants and grasses. When properly designed, landscaping	
6-13	choices can significantly contribute to water conservation. Reduce lawn/turf to 50% of landscaped area.	_
0-13	Lawns require a large amount of water to maintain. By reducing the amount of lawn, water use can also be reduced.	
6-14	Builder captures rainwater for use in atrium, patio garden feature, landscaping and/or indoor water use.	1
0-14	Using rainwater helps with stormwater management, and also reduces demand on the municipal water system	- '
6-15	Greywater is collected, treated and reused throughout the project for landscaping and/or indoor water use.	5
	Reusing greywater helps reduce demand on the municipal water system	_
	TOTAL SECTION POINTS (min. 7 required):	
	ISINESS PRATICE	
This section	ISINESS FRATICE on deals more with manufacturers and builders office and business practices 9 (UNDER REVIEW)	
7-1	Products used for the project are manufactured within 800 km. (1 pt. for each product to a max. of 5	1 to 5

This section deals more with manufacturers and builders off Minimum 9 (UNDER REVIEW)		
7-1	Products used for the project are m products). Products made closer to the location of use distance the less energy used in moving the pro-	
7-2	Builder provides BUILT GREEN build systems manual for building manage Building owner education is an important com diminish the efficiency.	
7-3	Builders office and show homes pu renewable energy. Wind Energy is a cleaner way to provide energy	
7-4	Manufacturers and/or suppliers purch Wind Energy is a cleaner way to provide energy	
7-5	Builder supplies a minimum of 8" of to Compared to subsoil materials, topsoils usual distributions which leads to higher hydraulic con	
7-6	Development site provides communi Floor area made available to the City for not-for	
7-7	Development site provides for Publici i.e., Atriums, open courtyards etc. which are par	
7-8	Development includes a diversity of pts.) facilities and/or 20% with separa This type of development encourages neighbor	
7-9	Builder has written environmental po recycling program and energy efficie A statement of commitment helps to emphasize	
7-10	Manufacturer and/or supplier has a v include an office recycling program 2 pts.]. Doing business with others committed to the env	
7-11	Builder has written an environmen developments. The next step toward easing our reliance on no	
7-12	consume using renewable sources such as solar. Make provision Truck Management P	
	A truck management plan would minimize arrivals/departures, reuse of materials to reduce	

7

- 7-13 Delivery Area wheel washed/ treate
- 7-14 Builder's company vehicles are hybr
- 7-15 Builder uses radiantly supplied cold
- 7-16 Environmental certification for build
- 7-17 Builder agrees to construct and labe year. (3 pts. for 50% or 5 pts. for 100%)
 A commitment to the environment from the builders. Very BUILT GREEN project that
- and better efficiency.
 Contracted trades and/or supplie company, max 3 pts.).
 Using trades or suppliers who have successfully needs to be done and how it will be accompliant.



BUILT GREEN CHECKLIST

manufactured within 800 km. (1 pt. for each product to a max. of 5	2	1 to 5
e will have less embodied energy. Basically this means that the shorter the transportation roduct. Less energy used means fewer emissions.	LI	
lding owner manual and/or educational walkthrough and/or Green gers.	2	2
omponent to any high performance building. If the technology is not used correctly, it will		
purchase a minimum of 50% (1 pt.) up to 100% (2 pts.) solar, wind or		1 to 2
gy. Lower emissions benefit the environment.		
chase 50% or more solar, wind or renewable electricity. gy. Lower emissions benefit the environment.		1
topsoil as finish grading throughout site.	2	2
ually have higher aggregate stability, lower bulk density, and more favourable pore size onductivity, water-holding capacity, and aeration porosity.		
nity amenity space for not for profit community services. for-profit community use. (i.e., Assemblies, offices, educational facilities etc.).		2
icly Accessible Private Space .		1
part of the residential project but have links to/for public access.		
of housing types including 20% live/work units (2pts.), 25% mixed use (2 rate basement suite units (2pts.)		2 to 6
porhoods where people can live, work, shop etc. without having to drive. policy which defines their commitment (which must include an office		
cient lighting). ize profily and ultimately define a corporate culture.		1
a written environmental policy which defines their commitment (this must		
n and energy efficient lighting). (1 pt. per supplier/manufacturer, max. of	2	1 to 2
anvironment helps to promote the ideals of being earth friendly. ental policy which prioritizes milestones for future net zero housing		
ental policy which phonizes milestones for fordre her zero hoosing		1
non-renewable energy is net zero housing. Net zero houses produce as much energy as they lar, thermal, wind, geoexchange etc.		
t Plan, to avoid high congestion areas during construction.	1	1
ze the impact of trucks in the construction neighborhood. Features include scheduled ce truck traffic, communication with community and specific hours of work designated.		
ed during construction.	Page 9 of	1 f 10
ion in the neighborhoods where construction is taking place. wid or bio-diesel vehicles (1 pt. per vehicle to max, of 3 pts.).		1
ind to blocklesser verificies (p. p. ber verificie for fick, of s. p.s.). n't stop at construction. Using a hybrid vehicle produces lower harmful emissions. Diesel reduce fuel consumption by up to 75%.		
weather construction practice.		1
cient; this results in a great deal of wasted energy while reducing the quality of workmanship. oponents indoors.		
der's place of business (building, office etc.). 1 with various energy efficiency standards. Does your company work within an ENERGY STAR or		3
a wiin valious energy eniclency standards. Does your company work wiinin an energit stak or		
bel a min. of 50% of all projects to the BUILT GREEN standard per calendar %).		3 or 5
builder can expand energy efficiency exposure to a large number of home owners and other at is built is a reduction in material use, a reduction of green house gas emissions, less waste		
ers have successfully taken BUILT GREEN Builder Training. (1 pt. per	3	1 to 3
lly taken Built Green Builder Training means that there is common understanding about what lished, streamlining the process.		
TOTAL SECTION POINTS (min. 9 required):	12	
TOTAL CHECKLIST POINTS	141	





Market Overview - West Vancouver, BC **Milliken Developments** February 15, 2011

Based on our data, the West Vancouver market area had a total population of approximately 73,000 in 2011. The total seniors' population was about 14,700, or almost 20% of the total population. By 2021 it is forecasted to reach nearly 25%. The following table captures total and seniors' population statistics.

			P opulation of the second s	on								
Year	Van CMA	РМА	65-74	75-84	85+	65+	75+					
2006	2,111,581	69,734	6,424	5,243	2,098	13,765	7,341					
2011	2,415,782	73,042	7,150	5,067	2,514	14,731	7,581					
2014	2,538,522	73,714	8,541	4,893	2,623	16,057	7,516					
2016	2,621,378	74,017	9,149	4,913	2,687	16,749	7,600					
2021	2,839,988	74,498	10,063	5,430	2,664	18,157	8,094					
	Percentage of PMA Population											
Year			65-74	75-84	85+	65+	75+					
2006			9.2%	7.5%	3.0%	19.7%	10.5%					
2011			9.8%	6.9%	3.4%	20.2%	10.4%					
2014			11.6%	6.6%	3.6%	21.8%	10.2%					
2016			12.4%	6.6%	3.6%	22.6%	10.3%					
2021			13.5%	7.3%	3.6%	24.4%	10.9%					
		Poj	pulation Grow	th Forecast								
Period	Van CMA	PMA	65-74	75-84	85+	65+	75+					
2006 - 2011	14.4%	4.7%	11.3%	-3.4%	19.8%	7.0%	3.3%					
2011 - 2014	5.1%	0.9%	19.5%	-3.4%	4.3%	9.0%	-0.9%					
2014 - 2016	3.3%	0.4%	7.1%	0.4%	2.4%	4.3%	1.1%					
2016 - 2021	8.3%	0.6%	10.0%	10.5%	-0.9%	8.4%	6.5%					

			Populati	on								
Year	Van CMA	РМА	65-74	75-84	85+	65+	75+					
2006	2,111,581	69,734	6,424	5,243	2,098	13,765	7,341					
2011	2,415,782	73,042	7,150	5,067	2,514	14,731	7,581					
2014	2,538,522	73,714	8,541	4,893	2,623	16,057	7,516					
2016	2,621,378	74,017	9,149	4,913	2,687	16,749	7,600					
2021	2,839,988	74,498	10,063	5,430	2,664	18,157	8,094					
	Percentage of PMA Population											
Year			65-74	75-84	85+	65+	75+					
2006			9.2%	7.5%	3.0%	19.7%	10.5%					
2011			9.8%	6.9%	3.4%	20.2%	10.4%					
2014			11.6%	6.6%	3.6%	21.8%	10.2%					
2016			12.4%	6.6%	3.6%	22.6%	10.3%					
2021			13.5%	7.3%	3.6%	24.4%	10.9%					
		Poj	pulation Grow	th Forecast								
Period	Van CMA	PMA	65-74	75-84	85+	65+	75+					
2006 - 2011	14.4%	4.7%	11.3%	-3.4%	19.8%	7.0%	3.3%					
2011 - 2014	5.1%	0.9%	19.5%	-3.4%	4.3%	9.0%	-0.9%					
2014 - 2016	3.3%	0.4%	7.1%	0.4%	2.4%	4.3%	1.1%					
2016 - 2021	8.3%	0.6%	10.0%	10.5%	-0.9%	8.4%	6.5%					

			Populatio	on							
Year	Van CMA	РМА	65-74	75-84	85+	65+	75+				
2006	2,111,581	69,734	6,424	5,243	2,098	13,765	7,341				
2011	2,415,782	73,042	7,150	5,067	2,514	14,731	7,581				
2014	2,538,522	73,714	8,541	4,893	2,623	16,057	7,516				
2016	2,621,378	74,017	9,149	4,913	2,687	16,749	7,600				
2021	2,839,988	74,498	10,063	5,430	2,664	18,157	8,094				
Percentage of PMA Population											
Year			65-74	75-84	85+	65+	75+				
2006			9.2%	7.5%	3.0%	19.7%	10.5%				
2011			9.8%	6.9%	3.4%	20.2%	10.4%				
2014			11.6%	6.6%	3.6%	21.8%	10.2%				
2016			12.4%	6.6%	3.6%	22.6%	10.3%				
2021			13.5%	7.3%	3.6%	24.4%	10.9%				
		Poj	pulation Growt	th Forecast							
Period	Van CMA	РМА	65-74	75-84	85+	65+	75+				
2006 - 2011	14.4%	4.7%	11.3%	-3.4%	19.8%	7.0%	3.3%				
2011 - 2014	5.1%	0.9%	19.5%	-3.4%	4.3%	9.0%	-0.9%				
2014 - 2016	3.3%	0.4%	7.1%	0.4%	2.4%	4.3%	1.1%				
2016 - 2021	8.3%	0.6%	10.0%	10.5%	-0.9%	8.4%	6.5%				

The West Vancouver area is one of the most affluent in the GVA. The following table illustrates the difference in average seniors' and household incomes.

Average Incomes											
	65-74 75+ Household										
РМА	Van CMA	РМА	Van CMA	PMA	Van CMA						
\$66,224	\$32,198	\$46,553	\$28,671	\$126,195	\$72,639						
51.4%	Delta	38.4%	Delta	42.4%	Delta						

West Vancouver also has the highest priced real estate in the GVA. According to Greater Vancouver Real Estate Board statistics, the House Price Index* (HPI) for West Vancouver was \$1,608,800 in January 2012, almost 2.5 times the corresponding Vancouver HPI at \$660,600. In fact, the next highest HPI is Vancouver West at \$933,600. This will have a major impact on affordability since it is well documented that seniors count on equity release from the sale of their home in moving to retirement housing.

As noted above, the population of seniors' 65 years of age and older in the market area is estimated at 14,730. Based on our research and analysis of dementia occurrence, we estimate that in total about 1,585, or 10.8% of the population, have a need for memory care assistance.

* The MLS® HPI is a more stable price indicator than average prices, because it tracks changes of "middle-of-the-range" or "typical" homes and excludes the extreme high-end and low-end properties

File No. NYKV984020

Milliken Developments 234 19th Street West North Vancouver, BC V7M 1X5

Attention: Ms. Kate Milliken Binns

Re: Market Overview for a Proposed Assisted Living & Memory Care Retirement Residence 825 Taylor Way, West Vancouver, BC

Dear Ms. Milliken Binns:

We have completed investigations and analyses pursuant to your request for a market overview of the assisted living and memory care market in the West Vancouver area, specifically relating to your proposal for development of the above noted property. The purpose is to examine potential demand for a luxury retirement residence providing assisted living (AL) and memory care (MC) in West Vancouver. The intended use is for internal planning and decision making and no other use.

The following map captures the market area under analysis.



Research, Valuation & Advisory | Cost Consulting | Realty Tax Consulting | Geomatics 33 Yonge Street, Suite 500, Toronto, ON M5E 1G5 Canada T 416.641.9500 F 416.641.9501 www.altusgroup.com



Market Overview – West Vancouver, BC Milliken Developments February 15, 2011



However, the subject proposal involves an upscale offering, commensurate with the affluent profile of the West Vancouver community. When we take into consideration affordability factors, including income levels and housing values, we estimate that the potential qualified demand is for over 300 memory care spaces. In addition, we estimate that the need for assisted daily living would add up to 150 spaces for a total of 450 spaces.

It is also well documented in surveys that wealthy neighbourhoods tend to draw significant demand from outside the primary market area due to "influencers", or adult children living in the area. Seniors very often choose to relocate closer to their adult children (and grandchildren). This tendency is more common in assisted living and memory care than independent living. While our own research indicates that between 25% and 35% of demand comes from outside a ten kilometre radius of the site, it is our experience that the ratio is typically upwards of 50% for affluent areas.

Based on our research and demand modeling, we estimate that the total potential demand would be for as many as 900 AL/MC spaces in an upscale residence in West Vancouver.

Our research into existing supply indicated a total of 394 existing care beds in the market, including both funded and private long term care and private retirement residences.

Property Name	Operator	Units
Amica at West Vancouver	Amica	34
Hollyburn House	Revera	36
Kiwanis Manor	InSite Housing	30
West Vancouver Care Centre	VCHA	79
Capilano Care Centre	Revera	73
Inglewood Care Centre	VCHA	142
	Total	394



Market Overview – West Vancouver, BC Milliken Developments February 15, 2011

The only competitive high-end, private pay supply to the proposed subject development would be Amica West Vancouver and Hollyburn House. Opened in 2006, Amica is a 118 suite independent living residence with a secured floor containing 32 suites. It is primarily for assisted living but they do provide early dementia care. Hollyburn House opened in 1987 and has been renovated over the years. It has a designated wing containing 36 units for private pay care, including dementia.

Therefore, only 70 spaces are available for private pay care in upscale retirement residences in West Vancouver and neither specializes in memory care. The nearest true competitor is Sunrise Lynn Valley in North Vancouver which is reported to have a long waiting list.

The balance of existing supply (324 beds) noted in the chart involved publicly funded or subsidized care units. While they may have some impact on demand, they are there for seniors who are not income qualified in our analysis. Notwithstanding, based on our needs analysis, that this segment of the market is also significantly under-supplied in West Vancouver.

Conclusion

Based our research and analysis, we conclude that the West Vancouver market is significantly undersupplied with respect to upscale assisted living and memory care spaces, having a potential demand for 900 seniors relative to an existing supply of only 70 units. This is supported by the long waiting lists at other comparable upscale residences in the GVA such as Sunrise Senior Living.

We hereby certify that we have no present or contemplated interest in the herein described property of any kind whatsoever. If you require any further information on this matter, please do not hesitate to contact the undersigned.

Respectfully submitted, Altus Group Limited



Stephen Hiscox, AACI, PApp. Senior Director



MMM Group Limited

Suite 700 – 1045 Howe Street Vancouver, BC V6Z 2A9 t: 604-685-9381 | f: 604-683-8655

www.mmm.ca

December 7, 2012

File: 5012230-001

Milliken Developments 901 West 3rd Street, Suite 304 North Vancouver, BC V7P 3P9

Attention: Ms. Kate Milliken-Binns

Dear Ms. Milliken-Binns,

Reference: Traffic Impact Study 707 Keith Road – West Vancouver, BC

As part of its Rezoning and Development Permit application, Milliken Developments retained MMM Group to prepare a Traffic Impact Study of their proposed Supportive Living and Memory Care community on the surrounding road network. This letter report presents our findings, recommendations, and conclusions regarding the need for any improvements to the adjacent and nearby transportation system in order to maintain a satisfactory level of service, an acceptable level of safety, and the appropriate access provisions. Key items that have been considered include, in no particular order:

- ✓ Spacing between the proposed site driveway and the Taylor Way intersection
- ✓ Trip generation rates and parking generation ratios
- \checkmark Impact on traffic on the surrounding road network

PROPOSED DEVELOPMENT

As shown in **Figure 1**, Milliken Developments is proposing to construct a 92-suite / 110-resident (bed) Supportive Living and Memory Care community on two single-family residential lots (707 Keith Road and 525 Taylor Way) which are located in the northwest corner of the intersection of Taylor Way and Keith Road in the District of West Vancouver (District). Access to the eight surface and 32 underground parking spaces would be provided from a right-in / right-out driveway located on Keith Road (see **Figure 2**.)

COMMUNITIES TRANSPORTATION BUILDINGS INFRASTRUCTURE



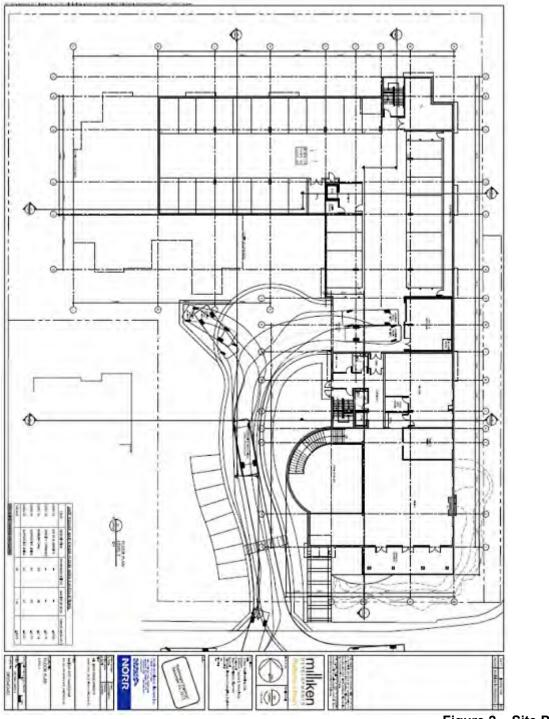
the Taylor Way intersection



December 7, 2012 Milliken Developments Ms. Kate Milliken-Binns



Figure 1 – Vicinity Map



COMMUNITIES TRANSPORTATION BUILDINGS INFRASTRUCTURE





METHODOLOGY

In order to address the District's requirements, MMM Group completed the following work plan:

- ✓ Confirmed the scope of the Traffic Impact Study with District staff.
- Conducted peak period trip generation surveys at the 107-unit Sunrise of Lynn Valley assisted living facility located at 980 Lynn Valley Road, North Vancouver on Tuesday, November 20, 2012 between 7:00 and 9:00 a.m. and 4:00 and 6:00 p.m.
- ✓ Visited the site and surroundings on Monday, November 26, 2012 to clearly understand the study area in terms of current access, street laning, parking, pedestrian and cyclist facilities, transit, and traffic control measures.
- ✓ Estimated background traffic for the study horizon (2022) which incorporates traffic generated by the Evelyn by Onni project plus the annual growth rate of 1.0 percent per year provided by the Ministry.
- Estimated site-generated traffic for the development (at build-out) based on trip rate results of the trip generation survey, information in MMM Group files measured at similar developments in Metro Vancouver as well as data published in the Institute of Transportation's *Trip Generation*, *8th Edition*.
- ✓ Quantified the traffic generated by existing uses, i.e. single-family homes
- ✓ Quantified the amount of new site-generated vehicular traffic that will be added to the adjacent road at build-out (= proposed development – existing uses)
- ✓ Estimated directional distribution for the development (at build-out) using trip orientation established during the rezoning process for the Evelyn by Onni project and assigned sitegenerated traffic to the road network for the 2022 peak hour scenarios.
- ✓ Estimated total traffic for the 2022 horizon year by summing the site-generated and background traffic.
- ✓ Used Synchro 8 software to evaluate operational performance (i.e. delays, queues, etc.) at study intersections for the following scenarios:
 - Existing (2012) weekday AM and PM peak hours
 - Future (2022) weekday AM and PM peak hours without the development
 - o Future (2022) weekday AM and PM peak hours with the development

During the weekday PM peak hour, southbound traffic queues on Taylor Way were observed to spill back from the Marine Drive intersection through the Keith Road intersection. As such, the capacity of the southbound through lanes (in Synchro) was reduced to 1000 vehicles per hour (weekday afternoon peak hour only) to better reflect observed capacity of the southbound movement through the intersection.

✓ Reviewed and commented on site circulation, pedestrian connections and parking supply.

December 7, 2012 Milliken Developments Ms. Kate Milliken-Binns

FINDINGS

Existing Traffic Volumes

Existing weekday morning and afternoon Saturday midday peak hour traffic volumes at the intersection of Keith Road and Taylor Way are illustrated in **Figure 3**. As suggested above, southbound traffic on Taylor Way experiences long queues (and corresponding long delays) during peak periods. Queues spillback from the Marine Drive intersection, resulting from capacity constraints on the Lions Gate Bridge. This condition was observed during the traffic counts for the weekday afternoon peak hour only (i.e. did not occur during the morning peak hour).

Trip Generation Counts

Trip generation counts were conducted by MMM Group to measure the trip generation at a similar Supportive Living and Memory Care community, namely Sunrise of Lynn Valley in North Vancouver. Statistics for the existing and proposed Supportive Living and Memory Care communities are compared in **Table 1**.

Table 1: Comparison of Building Statistics

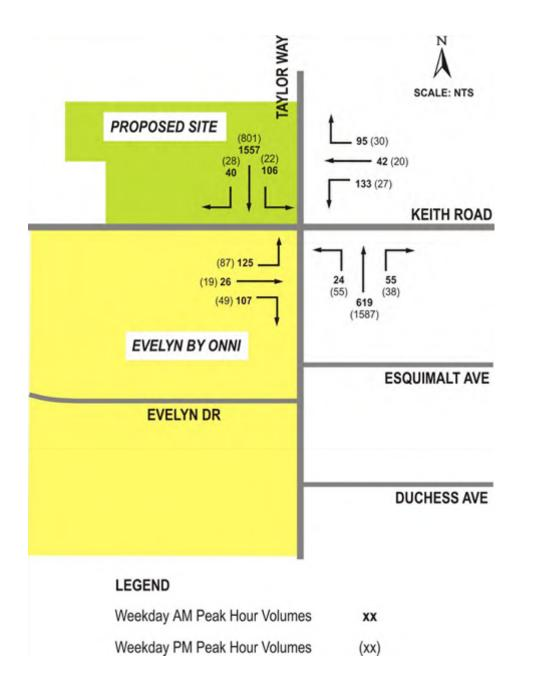
Characteristic	Sunrise of Lynn Valley (Existing)	707 Keith Road (Proposed)
Building		
Land Use	Supportive Living and Memory Care	Supportive Living and Memory Care
Suites	96	92
Residents (Beds)	107	110
Other Variables		
Classification of adjacent street	Major Arterial	Major Road
Availability of on-street parking	Prohibited	Limited
• No. of bus routes on adjacent street	3	1
Distance to nearest bus stop	<200m	<200m
Distance to nearest residences	<200m	<200m

As shown in Table 1, the existing and proposed Supportive Living and Memory Care communities share similar characteristics including availability of transit service, lack of nearby on-street parking, and classification of adjacent streets.

COMMUNITIES TRANSPORTATION BUILDINGS INFRASTRUCTURE









December 7, 2012 Milliken Developments Ms. Kate Milliken-Binns

Published data indicates that trip generation peaks at Supportive Living and Memory Care communities during the weekday AM and PM peak hours.¹ The trip generation at Sunrise of Lynn Valley is summarized in Table 2 for typical weekday AM and PM peak hours with published trip generation rates provided for comparative purposes.

Table 2 – Supportive Living and Memory Care Trip Rates

Source	Independent	AN	l Peak Hou	r	PN	l Peak Hou	r	Nutri
	Variable	Entering	Exiting	Total*	Entering	Exiting	Total*	Notes
Trip Generation Survey	Beds	73%	27%	0.24	41%	59%	0.30	1
ITE	Beds	65%	35%	0.14	44%	56%	0.22	2

Notes: * - vehicle trips per independent variable, e.g. bed

Engineers, 2008)

A key finding is that the trip rates and directional distribution measured at Sunrise of Lynn Valley provide a conservative (or high) estimate of trip generation for the proposed form of development.

Site Generated Traffic

Trip rates used to estimate site-generated traffic for the existing and proposed forms of development during the weekday AM and PM peak hours are summarized in Table 3.

Table 3 – Weekday Peak Hour Trip Rates

Land Use	Independent	AN	l Peak Hou	r	PM	Peak Hou	r	Source
	Variable	Entering	Exiting	Total*	Entering	Exiting	Total*	Source
Supportive Living and Memory Care	Beds	73%	27%	0.24	41%	59%	0.30	1
Single-Family Residential	Dwelling Units	25%	75%	0.75	63%	37%	1.01	2

* - vehicle trips per independent variable, e.g. bed Notes

1 – Trip Generation Survey, Tuesday, November 20, 2012 - Sunrise of Lynn Valley, North Vancouver 2 - Land Use 210: Single-Family Residential, Trip Generation, 8th Edition (Washington, DC: Institute of

Transportation Engineers, 2008)

The site-generated traffic volumes for the proposed development are presented in Table 4.

¹ *Trip Generation, 8th Edition* (Washington, DC: ITE, 2008)

COMMUNITIES TRANSPORTATION BUILDINGS INFRASTRUCTURE

COMMUNITIES TRANSPORTATION BUILDINGS INFRASTRUCTURE



1 – Trip Generation Survey, Tuesday, November 20, 2012 - Sunrise of Lynn Valley, North Vancouver

2 – Land Use 254: Assisted Living, Trip Generation, 8th Edition (Washington, DC: Institute of Transportation



Table 4 – Site-Generated Traffic Volumes*

A	M Peak Hou	r	PM Peak Hour			
Entering	Exiting	Total	Entering	Exiting	Total	
20	7	27	13	20	33	
<u>-1</u>	<u>-1</u>	<u>-2</u>	<u>-1</u>	<u>-1</u>	<u>-2</u>	
19	6	25	12	19	31	
	20 <u>-1</u>	20 7 <u>-1</u> <u>-1</u> 19 6	$ \begin{array}{cccccccccccccccccccccccccccccccccccc$	$\begin{array}{cccccccccccccccccccccccccccccccccccc$	$\begin{array}{cccccccccccccccccccccccccccccccccccc$	

When completed, the development is expected to add 25 new vehicle trips (= 19 entering + 6 exiting) to the road network during the weekday AM peak hour of adjacent street traffic and 31 vehicle trips (= 12 entering + 19 exiting) during the PM peak hour.

Trip Distribution and Traffic Assignment

Site-generated traffic was distributed using trip orientation established during the rezoning process for the Evelyn by Onni project across the street:

- ✓ 20% to/from west
- ✓ 30% to/from north
- ✓ 50% to/from south

The assignment of site-generated traffic to the study intersection is illustrated in Figure 4 and accounts for the right-in / right-out movements at the site driveway plus the new roundabout just west of the site at Keith Road and Evelyn Drive. Consequently, site-generated traffic must approach from Taylor Way while departing traffic has an opportunity to U-turn at Evelyn Drive in order to turn north (left) or south (right) at Taylor Way.

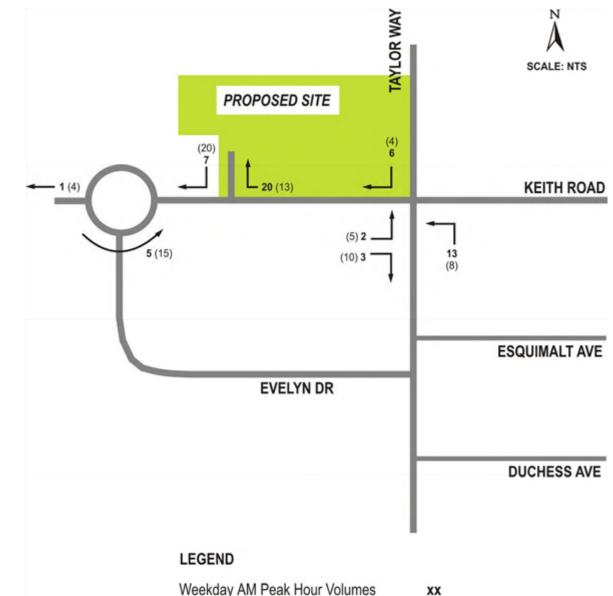
Future (2022) Total Traffic

The background 2022 peak hour traffic volumes (i.e. without development) incorporates traffic generated by the Evelyn by Onni project plus the annual growth rate of 1.0 percent per year provided by the Ministry. Given that traffic volumes at the Keith Road / Taylor Way intersection currently operate at capacity during peak periods, increases in through traffic may result in longer queues rather than more traffic traveling through the intersection.

Future 2022 total traffic volumes were determined by adding the site-generated traffic volumes to the 2022 future traffic volumes without development. Total traffic volumes are illustrated in Figure 5.

COMMUNITIES TRANSPORTATION BUILDINGS INFRASTRUCTURE

December 7, 2012 Milliken Developments Ms. Kate Milliken-Binns



Weekday AM Peak Hour Volum

Weekday PM Peak Hour Volumes

COMMUNITIES TRANSPORTATION BUILDINGS INFRASTRUCTURE



nes	XX

(xx)

Figure 4 – Site-Generated Traffic Volumes (at build-out)



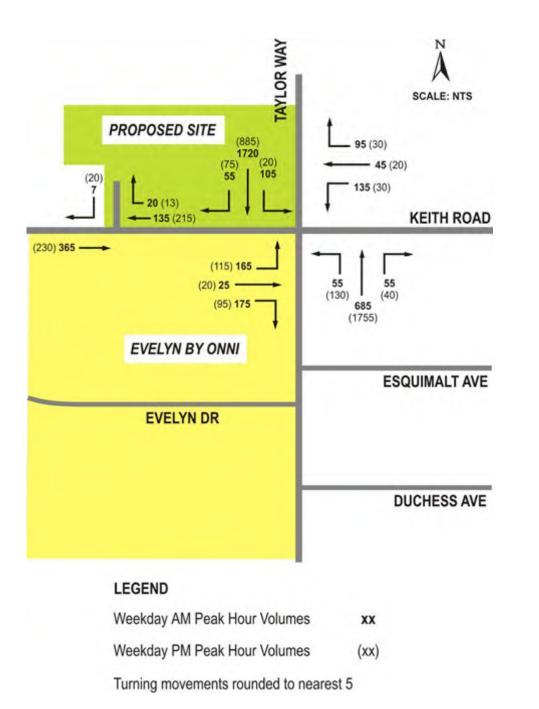


Figure 5 – Future (2022) Total Peak Hour Traffic Volumes

December 7, 2012 Milliken Developments Ms. Kate Milliken-Binns

Operational Analysis

The future analysis accounts for the right-in / right-out movements at the site driveway and includes improved laning on Keith Road at Taylor Way (west leg of intersection) which provides eastbound leftturn and right-turn lanes (each with 35m storage length). The remaining intersection approaches are modeled per existing conditions.

Reported measures of traffic performance include volume to capacity (v/c) ratio and a delay-based traffic Level of Service (LOS) indicator ranging from LOS A (ideal) to LOS F (over-saturated) conditions. Typical peak hour urban conditions are in the LOS C to LOS D range with average delays ranging from 20 to 55 seconds per vehicle at signalized intersections and 15 to 35 seconds per vehicle at unsignalized intersections. As a target for design parameters, LOS D for individual approaches is considered appropriate for the study area. The results - based upon the Highway Capacity Manual (Washington DC: Transportation Research Board, 2010) intersection capacity generated by the Synchro software – are attached to this report and summarized in **Table 5** for the following scenarios:

- ✓ Existing (2012) weekday AM and PM peak hours
- ✓ Future (2022) weekday AM and PM peak hours without the development
- ✓ Future (2022) weekday AM and PM peak hours with the development

Key findings from Table 5 include:

- ✓ Keith Road / Taylor Way:
 - planned improvements.
 - intersection through the Keith Road intersection.
- ✓ Keith Road / Driveway:
 - The site driveway is expected to operate al LOS B or better.

COMMUNITIES TRANSPORTATION BUILDINGS INFRASTRUCTURE

COMMUNITIES TRANSPORTATION BUILDINGS INFRASTRUCTURE



• During the weekday AM peak hour, the east and westbound approaches to this signalized intersection currently operate at LOS E and LOS F. These approaches are expected to continue operating at LOS E and LOS F in the future, even with the

• During the weekday PM peak hour, movements on all but one of the approaches operate at LOS D or better. Southbound traffic is expected to operate at LOS E, given that southbound traffic queues on Taylor Way spill back from the Marine Drive



Table 5 – Existing and Future Peak Hour Traffic Conditions

Location	Intersection	Movement	Existi	ng (2012)		e (2022) evelopment		e (2022) velopment
Control		LOS	V/C Ratio	LOS	V/C Ratio	LOS	V/C Ratio	
Weekday AM F	Peak Hour							
		EBL			F	1.74	F	1.87
		EBT	F	1.77	С	0.09	С	0.09
		EBR			F	1.34	F	1.36
Keith Road /		WBLT	F	1.12	E	0.89	Е	0.92
Taylor Way	Traffic Signal	WBR	В	0.35	В	0.38	С	0.39
Taylor way		NBL	А	0.13	А	0.23	В	0.29
		NBT	В	0.51	В	0.51	В	0.49
		SBL	А	0.28	А	0.29	А	0.28
		SBT	С	0.89	D	0.98	D	1.01
Keith Road /	Minor Street	WBTR		n/a		ı/a	А	0.01
Driveway	Stop Control	SBR		n/a	I	i/a	А	0.10
Weekday PM P	Peak Hour							
		EBL			D	0.66	D	0.67
		EBT	D	0.75	С	0.08	С	0.08
		EBR			А	0.33	А	0.34
Keith Road /		WBLT	С	0.28	D	0.29	D	0.28
Taylor Way	Traffic Signal	WBR	А	0.13	А	0.14	А	0.14
Taylor way		NBL	А	0.16	А	0.40	А	0.43
		NBT	С	0.90	С	0.97	С	0.97
		SBL	А	0.13	А	0.13	А	0.13
		SBT	С	0.89	Е	1.08	F	1.09
Keith Road /	Minor Street	WBTR		n/a		ı/a	А	0.03
Driveway	Stop Control	SBLR		11/a	I	i/a	А	0.15

Notes: NB = northbound, etc. L = left, etc. LOS = Level of Service, V/C Ratio = Volume-to-Capacity Ratio

December 7, 2012 Milliken Developments Ms. Kate Milliken-Binns

The results of the intersection queuing analysis are summarized in Table 6.

Table 6 – Comparison of Future (2022) Queues and Storage Length

		Storage	95th Percentile Queue Length (m)				
Location	Movement	Length (m)	Future (2022) without Development	Future (2022) with Development			
Weekday AM Pea	k Hour						
	EBL	35	85	85			
	EBT	n/a	10	10			
	EBR	35	15	25			
Keith Road /	WBT	n/a	55	50			
	WBR	channelized	15	15			
Taylor Way	NBL	45	10	10			
	NBT	n/a	75	75			
	SBL	40	15	15			
	SBT	n/a	280	280			
Weekday PM Pea	k Hour						
	EBL	35	40	40			
	EBT	n/a	10	10			
	EBR	35	15	10			
Keith Road /	WBT	n/a	20	20			
	WBR	channelized	5	0			
Taylor Way	NBL	45	20	20			
	NBT	n/a	300	305			
	SBL	40	5	5			
	SBT	n/a	180	185			

Key findings include:

- ✓ Northbound and southbound left-turn queue lengths on Taylor Way (from analysis) are within available storage limits.
- ✓ If forecasted site traffic volumes materialize, the eastbound left-turn queue may exceed available storage length during weekday peak hours and consequently block the site driveway.
- ✓ During peak hours, queues on Taylor Way are expected to range between 75 and 300m at the Keith Road intersection. Spillback from adjacent intersections, however, was observed during the weekday afternoon peak hour. Increases in traffic volume could, therefore, result in longer queues rather than increased intersection utilization.





Site Circulation

As illustrated in Figure 2, key circulation elements of the site include:

- ✓ Hardscaped road with an adjacent sidewalk connecting the site driveway on Keith Road and the underground parkade.
- ✓ Eight perpendicular visitor parking spaces located on the hardscaped road near the building entrance.
- ✓ A hammerhead turnaround at the entrance to the underground parkade.
- ✓ Designated loading area under the building adjacent to the lobby, kitchen, and waste and recycling room.
- ✓ Thirty-two underground parking spaces for visitors and staff.

Benefits of the current site plan include:

- ✓ The throat length at the site driveway would accommodate at least one vehicle, which is equal to the maximum number of vehicles expected to queue at this location.
- ✓ Site servicing (i.e. deliveries, garbage and recycling pick-up, etc.) would occur under the building thereby reducing, if not eliminating visual and auditory impacts.

Concerns about the current site plan include:

✓ Combining the loading area and the entrance to the underground parkade may result in truckpassenger car conflicts as trucks back into the loading area while passenger cars attempt to enter or exit the parkade. This concern could be mitigated by adding engineering controls (preferred) such as traffic signals, parabolic mirrors, etc.; or providing administrative controls (least preferred) such as having staff stop traffic while trucks manoeuvre around the loading area. December 7, 2012 Milliken Developments Ms. Kate Milliken-Binns

Pedestrian Connectivity

Sidewalk along Keith Road / Taylor Way – sidewalk would continue to be provided along the site frontage providing opportunities for residents, visitors and staff to walk to nearby destinations, e.g. bus stops on Taylor Way, shops and services at Park Royal.

Keith Road / Taylor Way Intersection – this signalized intersection is equipped with push-buttonactuated pedestrian signals and marked with crosswalks facilitating the movement of pedestrians across the intersection.



Figure 6 – Pedestrian Signals and Sidewalk on Northwest Corner of Keith Road / Taylor Way

COMMUNITIES TRANSPORTATION BUILDINGS INFRASTRUCTURE





Parking Supply

Forty off-street parking spaces (= 8 surface + 32 underground) would be provided on the site. As summarized in **Table 7**, the District's requirements yield a need for at least 34 vehicle parking spaces for the proposed development. The number of small car parking spaces on the site may not exceed 30% of the total parking spaces. Consequently, these requirements will be met.

Table 7 – Zoning Bylaw No. 4662, 2010 Parking Requirements

Land Use	Parking Ratio	Independent Variable	Parking Spaces
Assisted Living	1 parking space for every 3.3 beds, minimum	110 beds	34

Notes: Zoning Bylaw No. 4662, 2010. PH1 – Private Hospital 1. p 550-2

Table 8 compares the peak parking demand from the ITE *Parking Generation*. 4th Edition and a Lower Mainland assisted living facility.

Table 8 – Parking Demand at Supportive Living and Memory Care Communities

Source	Independent Variable	Parking Ratio	Peak Period Parking Demand	Notes
ITE	110 occupied beds	0.35 spaces per bed	39 spaces	1
Nikkei Place	110 occupied beds	0.36 spaces per bed	40 spaces	2

1 – Land Use 254: Assisted Living, Parking Generation, 4th Edition (Washington, DC: Institute of Transportation Notes: Engineers, 2010)

2 - Parking Utilization Survey of 72-bed Nikkei Home (Assisted Living), Burnaby, BC (Vancouver, BC: MMM Group (formerly ND LEA), May 2003)

Key findings include:

- ✓ At comparable Supportive Living and Memory Care Communities, the average peak parking demand varies from 0.35 to 0.36 parking spaces per bed
- ✓ At 0.36 parking spaces per bed, the proposed parking supply at 707 Keith Road equals the typical parking demand at comparable facilities (i.e. 0.35 to 0.36 parking spaces per bed)

December 7, 2012 Milliken Developments Ms. Kate Milliken-Binns

RECOMMENDATIONS

In light of the findings, the following recommendations are forwarded for consideration:

- 1. Limit movements at the site driveway to right-in / right-out through signage.
- 2. Revisit the design of the loading area with a view to adding engineering controls (preferred); such as traffic signals, parabolic mirrors, etc.; or providing administrative controls (least preferred) such as having staff stop traffic while trucks manoeuvre around the loading area.

SUMARY AND CONCLUSIONS

A 92-suite / 110-resident Supportive Living and Memory Care community is proposed for the northwest corner of Keith Road and Taylor Way in West Vancouver. Access to the eight surface and 32 underground parking spaces would be provided from a right-in / right-out driveway located on Keith Road. The site is currently occupied by two single-family dwelling units.

- \checkmark When completed, the development is expected to add 25 new vehicle trips (= 19 entering + 6 exiting) to the road network during the weekday AM peak hour of adjacent street traffic and 31 vehicle trips (= 12 entering + 19 exiting) during the PM peak hour.
- ✓ An operational analysis indicated that the site driveway on Keith Road is expected to operate at acceptable levels (i.e. LOS A or better) with the proposed development. Consequently, intersection improvements do not appear to be required.
- \checkmark At 35m, the proposed spacing between the site driveway and Taylor Way appears to be sufficient.
- ✓ The operational analysis indicated that the signalized intersection of Keith Road and Taylor Way currently operated at unacceptable levels (i.e. LOS E or worse) with and without the proposed development given the planned improvements.
- \checkmark The north and southbound left-turn lanes at the Keith Road / Taylor Way intersection are anticipated to accommodate future traffic volumes such that vehicle queues (generated by leftturning traffic) will not spill back into the through traffic lanes on Taylor Way.
- ✓ If forecasted traffic volumes generated by the adjacent Evelyn by Onni project materialize in 10 years, the eastbound left-turn queue may exceed available storage length during weekday peak hours. Consequently, northbound drivers leaving the site may choose to head west from the site, avoiding the Keith Road / Taylor Way intersection.
- ✓ The proposed parking supply (= 40 spaces) meets both District requirements (=34 spaces) and the peak demand observed at comparable facilities (=40 spaces).
- ✓ Improvements to the site plan and road network have been identified for consideration. These include turning restrictions at the site driveway and the design of the loading area.

COMMUNITIES TRANSPORTATION BUILDINGS INFRASTRUCTURE



Should you have any questions about our methodology, findings, recommendations or conclusions; please contact me at (604) 685-9381 or <u>vanweelderenf@mmm.ca</u>.

Yours truly,

MMM Group Limited

<original signed by>

Floris van Weelderen, P.Eng., PTOE Manager, Transportation Planning Associate Partner

Attachments:

Appendix A – Trip Generation Survey at Sunrise of Lynn Valley, North Vancouver, BC Appendix B – Intersection Capacity and Queuing (Synchro) Calculations

5012230-001-REP-01-Rev1 (TIS).doc

COMMUNITIES TRANSPORTATION BUILDINGS INFRASTRUCTURE



* * * * *

5012230-001 707 Keith Road - West Vancouver, BC 21-Nov-12 FvW / SW

Trip Generation Survey - Sunrise at Lynn Valley

Land use:	ITE 254 - Assisted Living					
Address:	980 Lynn Valley Road, North Vancouver, BC					
Date of Count:	20-Nov-12					
Day of Week:	Tuesday					
Light:	Dusk / Daylight					
Weather:	Cloudy					
Road Surface:	Damp					
Independent Variable:	96	rooms				
	107	beds				

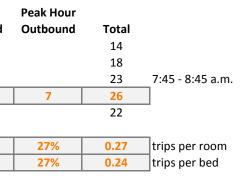
Weekday AM Peak Period

		Passenger Ca				Heavy Vehicle	•		Total		
Time of Day	Inbound	Outbound	Total	In	bound	Outbound	Total	Inbound	Outbound	Total	Inbound
7:00 AM	0	1	1		0	0	0	0	1	1	
7:15 AM	0	0	0		1	1	2	1	1	2	
7:30 AM	0	1	1		0	0	0	0	1	1	
7:45 AM	4	1	5		3	2	5	7	3	10	19
8:00 AM	4	1	5		0	0	0	4	1	5	
8:15 AM	5	1	6		0	1	1	5	2	7	
8:30 AM	3	1	4		0	0	0	3	1	4	73%
8:45 AM	3	3	6		0	0	0	3	3	6	73%

Weekday AM Peak Period

	0	r
Time of Day Inbound Ou	utbound	Total
4:00 PM 2	3	5
4:15 PM 3	4	7
4:30 PM 2	6	8
4:45 PM 2	3	5
5:00 PM 6	4	10
5:15 PM 3	6	9
5:30 PM 4	1	5
5:45 PM 2	4	6

	Heavy Vehicle	2		Total				Peak Hour		
Inbound	Outbound	Total	Inbound	Outbound	Total		Inbound	Outbound	Total	
0	1	1	2	4	6				26	
0	0	0	3	4	7	_			30	
0	0	0	2	6	8		13	19	32	4:30 - 5:30 p.m.
0	0	0	2	3	5	_			29	_
0	0	0	6	4	10				30	
0	0	0	3	6	9	_				
0	0	0	4	1	5		41%	59%	0.33	trips per room
0	0	0	2	4	6		41%	59%	0.30	trips per bed



TECHNICAL MEMO

5012230-001	From:	Floris van Weelderen, P.Eng., PTOE
	Date:	August 30, 2013
Off-street Parking Supply		
707 Keith Road - West Vancouver, BC		
	Off-street Parking Supply	Off-street Parking Supply

This technical memorandum presents the rationale for providing 40 off-street parking spaces at the 103resident (bed) Supportive Living and Memory Care community proposed for the northwest corner of the intersection of Taylor Way and Keith Road in the District of West Vancouver (District).

Proposed Off-Street Parking Supply

Visitors 30 parking spaces

Staff <u>10 parking spaces</u>*

Total 40 parking spaces

Note: * - For key periods, such as Mother's Day, staff parking would be reduced to 2 stalls for that day only, allowing for 38 visitor stalls.

Parking Demand derived from First Principles

- Residents
 - Maximum number of residents 103
 - Total residents when accounting for turnover 100
 - Residents are no longer able to drive and do not have cars
- Visitors
 - Typical visiting hours are 8:00 a.m. 8:00 p.m., seven days per week
 - Each resident typically receives 1 visitor every 2 days staying for up to 2 hours
 Equates to an average of 50 visitors per day or 350 visitors per week
 - Disproportionate number of visitors on weekend days; consequently
 - Assume 40 visitors per day on typical weekday, i.e. Monday Friday
 - Assume 75 visitors per day on Saturday and Sunday
 - Totals to 350 visitors per week
 - Visitor parking demand typically peaks at 7 vehicles on a typical weekday
 - = 40 visitors per day / 12 visiting hours per day * 2 hours per visitor * 1 visitor per vehicle
 - Visitor parking demand typically peaks at 13 vehicles on a typical Saturday and Sunday
 = 75 visitors per day / 12 visiting hours per day * 2 hours per visitor * 1 visitor per vehicle
- Staff

o 10 stalls reserved for staff parking, leaving 30 stalls for visitors

o Balance of staff will use other modes of transport, e.g. transit, bicycle, carpool, etc.

Residents	0 parking spaces
Visitors	7-13 parking spaces
Staff	10 parking spaces
Total	17-23 parking spaces

Conclusion

The proposed parking supply (40 spaces) exceeds the peak parking demand (23 spaces) when estimated using first principles.

Suite 700 - 1045 Howe Street, Vancouver, BC V6Z 2A9 | T: 604.685.9381 | F: 604.683.8655 | W: www.mmm.ca





Traffic and Transportation



Site Generated Traffic:

Time of Day / Scenario	Existing Homes	Proposed Development
Weekday AM Peak Hour	2 vph	27 vph
Weekday PM Peak Hour	2 vph	33 vph

Note: vph = vehicles per hour

- Amount of traffic generated is comparable to other Supportive Living and Memory Care • communities in North Vancouver.
- Total peak vehicle trip generation would be in the order of **one car every two minutes**.

Site driveway on Keith Road

- Expected to operate at acceptable levels (LOS A) given low volumes.
- Movements should be limited to right-in / right-out through signage. •
- Signalized intersection of Taylor Way / Keith Road
 - Expected to continue operating at unacceptable levels (LOS E or worse) with development. •
 - Site-generated traffic (27 vph) < 1 percent of total intersection traffic (3,215 vph). •



Net Change

+25 vph +31 vph

XIIV MMMGROUP



Parking Off-street parking supply (= 40 spaces):



• Exceeds District requirements (= 34 spaces)

• Exceeds peak demand based on anticipated travel behavior (= 23 spaces)



